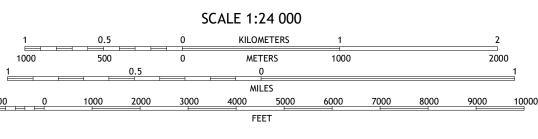


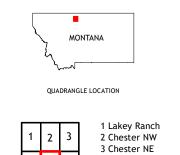
WU

Grid Zone Designation 12U



CONTOUR INTERVAL 10 FEET NORTH AMERICAN VERTICAL DATUM OF 1988

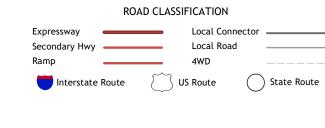
This map was produced to conform with the National Geospatial Program US Topo Product Standard, 2011. A metadata file associated with this product is draft version 0.6.18



ADJOINING QUADRANGLES

4 Tiber

5 Joplin 6 Sagebrush Coulee 7 Poverty Coulee 8 Poverty Coulee NE



CHESTER, MT

2020

