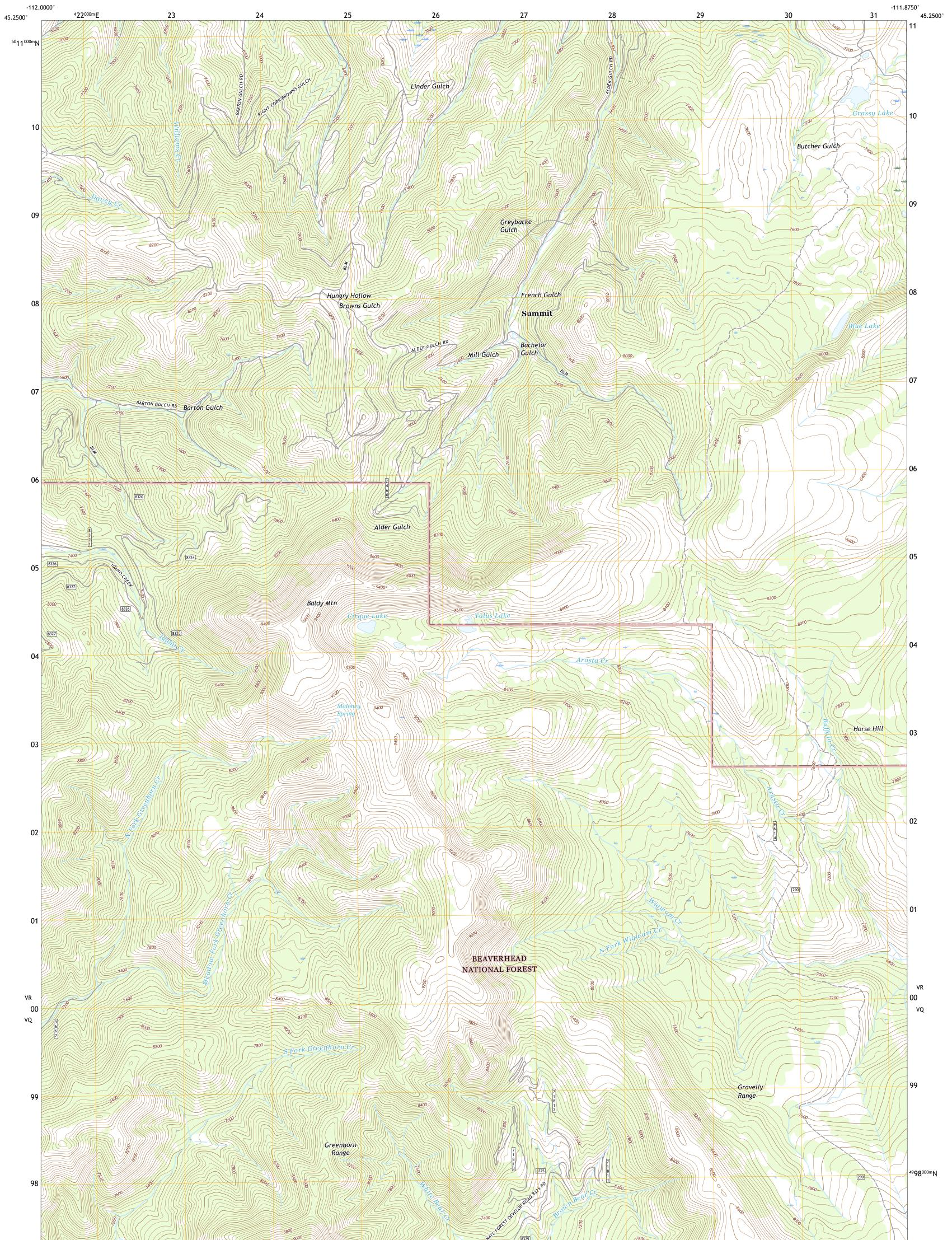




POTEST SERVICE

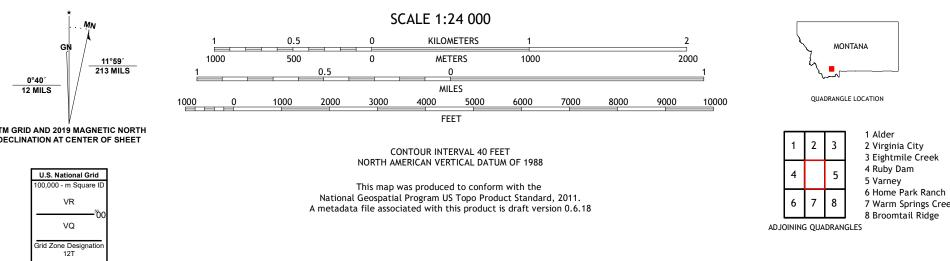
CIRQUE LAKE QUADRANGLE MONTANA - MADISON COUNTY 7.5-MINUTE SERIES

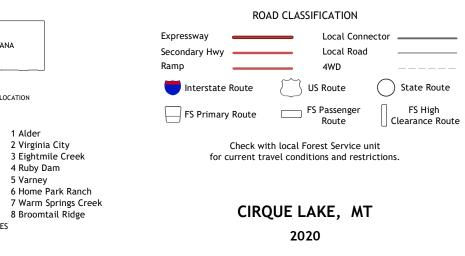




Produced by the United States Geological Survey North American Datum of 1983 (NAD83) World Geodetic System of 1984 (WGS84). Projection and 1 000-meter grid:Universal Transverse Mercator, Zone 12T This map is not a legal document. Boundaries may be generalized for this map scale. Private lands within government reservations may not be shown. Obtain permission before entering private lands.

Imagery		NAIP, Septemb	er 2015 - January	/ 2016	
Roads	U.S	Census	Bureau,	2016	UTM
Roads within US Forest	Service La	ands	FSTopo	Data	DE
	with limited	Forest Service	updates, 2013 -	2017	
Names			GNIS, 1980 -	2020	
Hydrography	National H	lydrography Da	taset, 2002 -	2020	
Contours	Natio	onal Elevation	n Dataset,	2001	
BoundariesMultiple so	ources; see	metadata f	ile 2018 -	2019	
Public Land Survey System	n		BLM,	2018	
WetlandsFWS	National	Wetlands	Inventory	2005	





NSN. 7643016376095 NGA REF NO. USGSX24K8811