


U.S. DEPARTMENT OF THE INTERIOR

U.S. GEOLOGICAL SURVEY

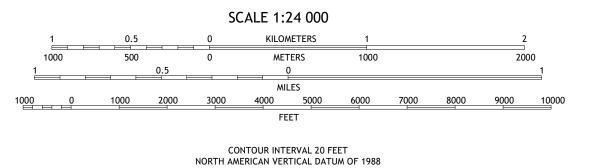


DP

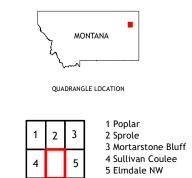
Grid Zone Designation

13T

48°N



This map was produced to conform with the National Geospatial Program US Topo Product Standard, 2011. A metadata file associated with this product is draft version 0.6.18



ADJOINING QUADRANGLES

6 Lisk Creek 7 Duplisse Creek South 8 Elmdale SW

