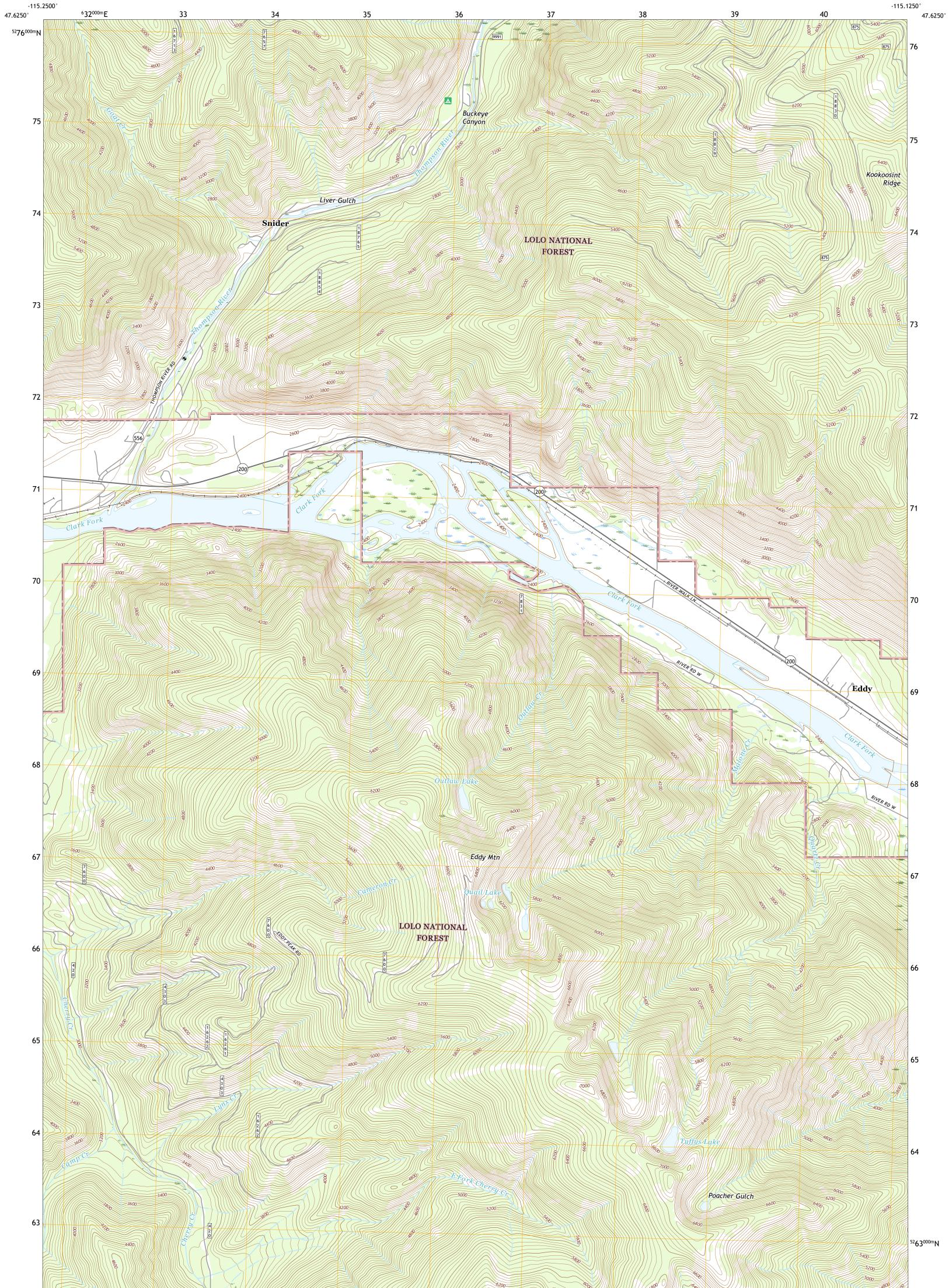


The National Map US Topo


ULSI SERVES

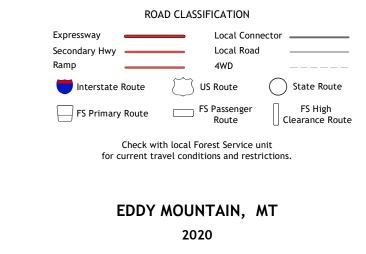
EDDY MOUNTAIN QUADRANGLE MONTANA - SANDERS COUNTY 7.5-MINUTE SERIES





**Produced by the United States Geological Survey** North American Datum of 1983 (NAD83) World Geodetic System of 1984 (WGS84). Projection and 1 000-meter grid:Universal Transverse Mercator, Zone 11T This map is not a legal document. Boundaries may be generalized for this map scale. Private lands within government reservations may not be shown. Obtain permission before entering private lands.





## NSN. 7 6 4 3 0 1 6 3 7 6 3 8 1 NGA REF NO. USGSX24 K136 0 4