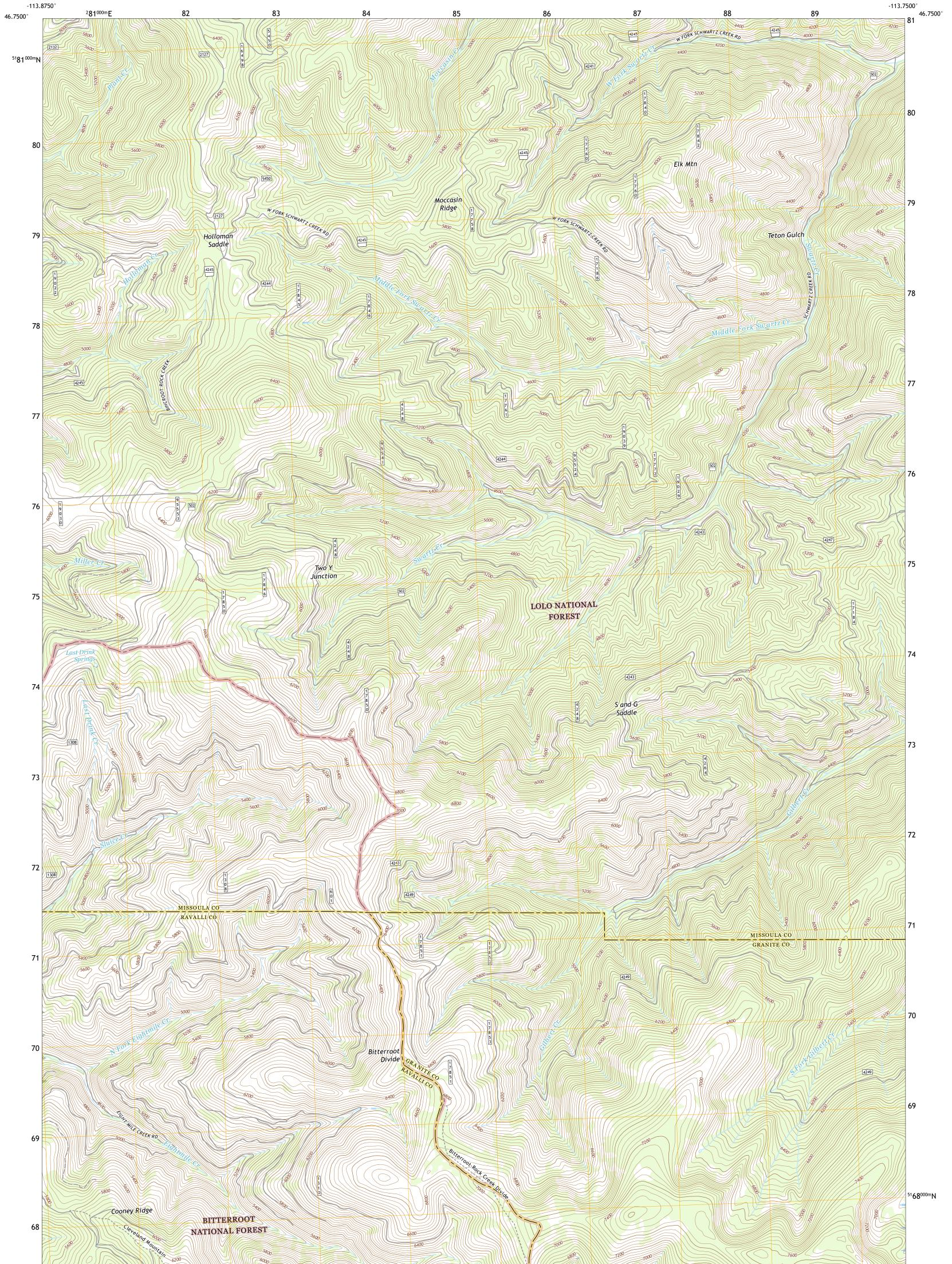




DELST SERVICE

ELK MOUNTAIN QUADRANGLE MONTANA 7.5-MINUTE SERIES





**Produced by the United States Geological Survey** North American Datum of 1983 (NAD83) World Geodetic System of 1984 (WGS84). Projection and 1 000-meter grid:Universal Transverse Mercator, Zone 12T This map is not a legal document. Boundaries may be generalized for this map scale. Private lands within government reservations may not be shown. Obtain permission before entering private lands.

 Imagery......NAIP, November 2015 - January 2016

 Roads......U.S. Census Bureau, Not Available

 Roads within US Forest Service Lands.......FSTopo Data

 with limited Forest Service updates, 2013


 Names.......GNIS, 1980 - 2020

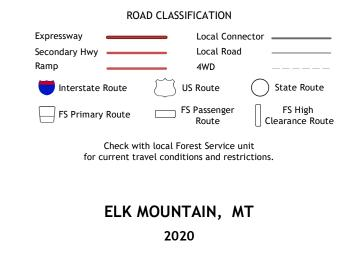
 Hydrography......National Hydrography Dataset, 2002 - 2019

 Contours......Nultiple sources; see metadata file 2019

 Public Land Survey System.......BLM, 2018

 Wetlands......FWS National Wetlands Inventory 2005 - 2009





## NSN. 7643016376401 NGA REF NO. USGSX24K13995