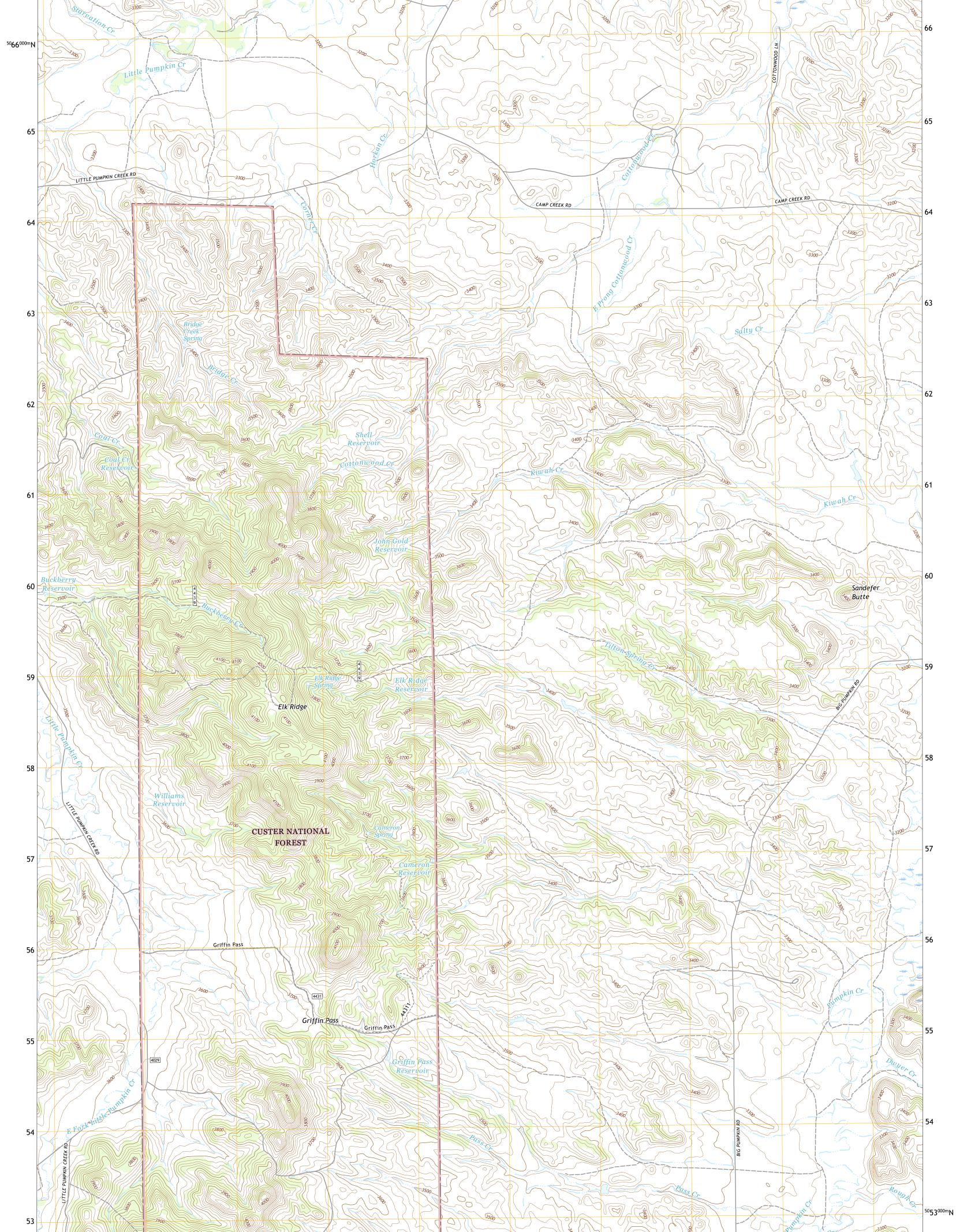


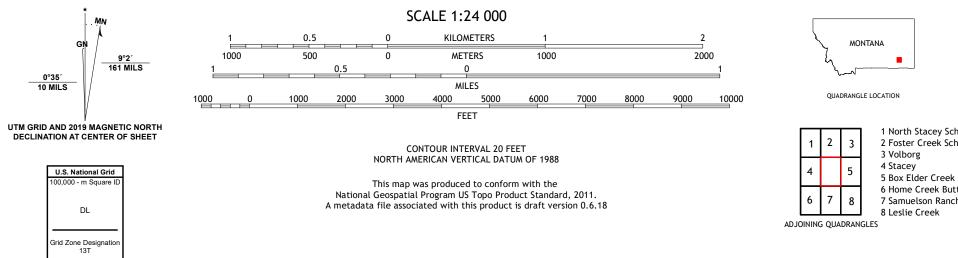
U.S. DEPARTMENT OF THE INTERIOR

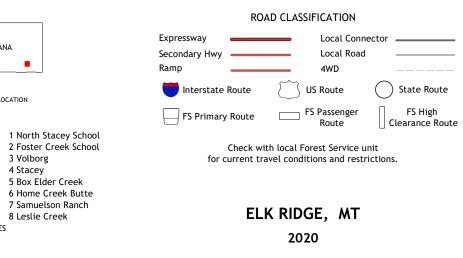




Produced by the United States Geological Survey North American Datum of 1983 (NAD83) World Geodetic System of 1984 (WGS84). Projection and 1 000-meter grid:Universal Transverse Mercator, Zone 13T This map is not a legal document. Boundaries may be generalized for this map scale. Private lands within government reservations may not be shown. Obtain permission before 0°35′ 10 MILS entering private lands.NAIP, September 2015 - January 2016 Imagery..... Roads.....

Hydrography......GNIS, 1980 - 2019 Hydrography......GNIS, 1980 - 2019 Contours.....National Hydrography Dataset, 2003 - 2019 Contours......Multiple sources; see metadata file 2018 - 2019 Public Land Survey System......BLM, 2018 Wetlands......BLM, 2018





NSN. 76430163764011