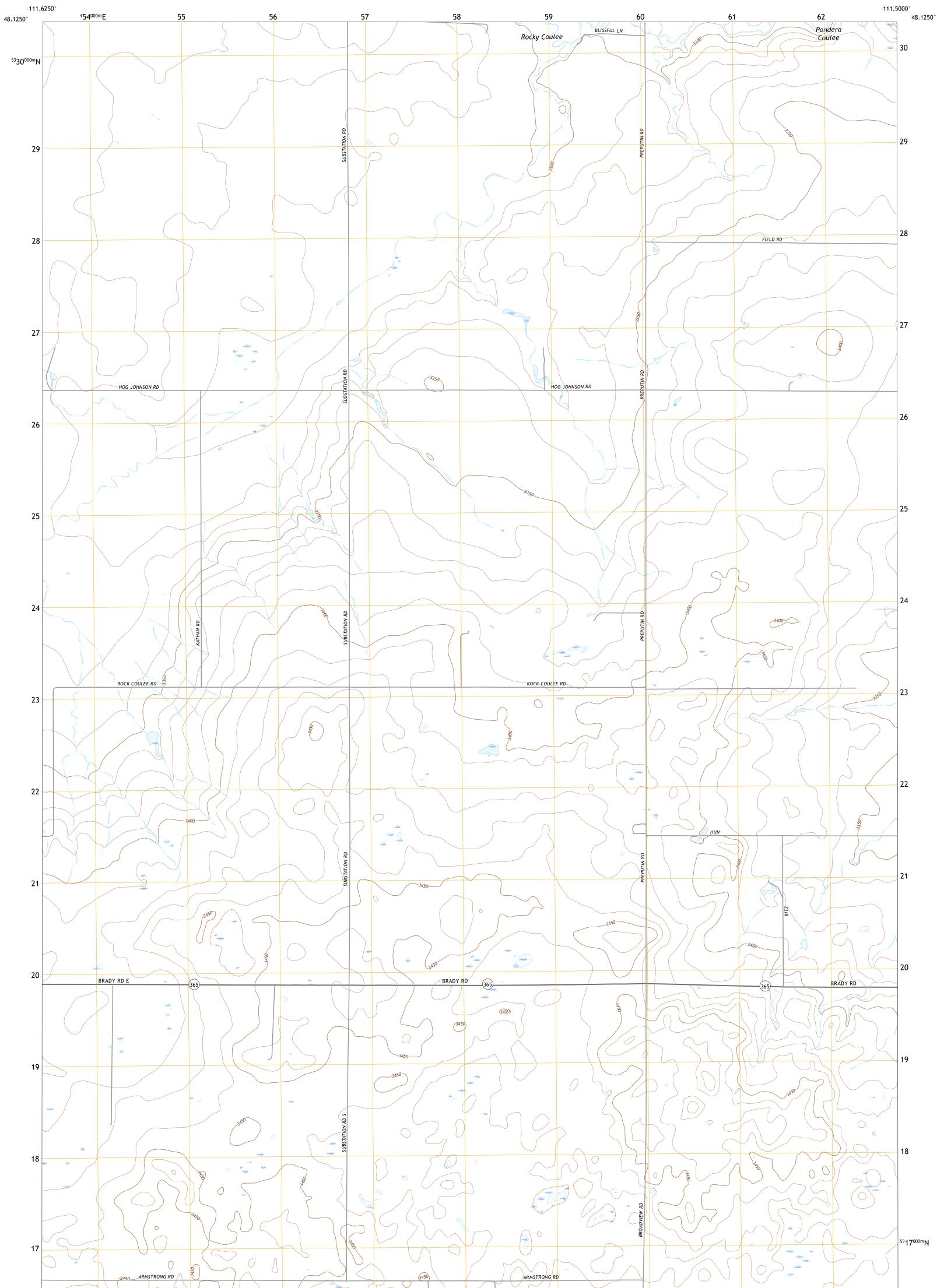
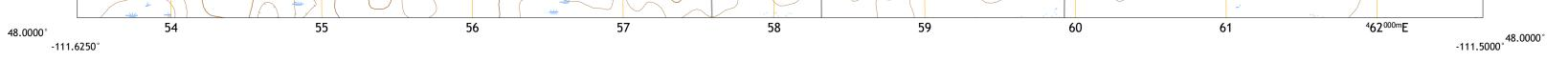


U.S. GEOLOGICAL SURVEY

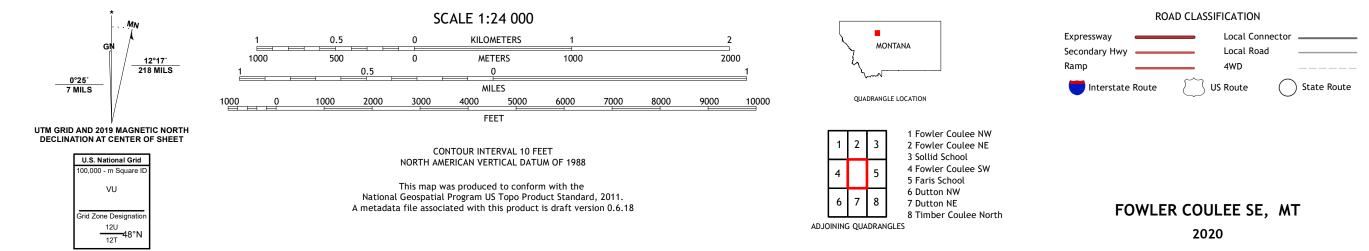
FOWLER COULEE SE QUADRANGLE MONTANA - PONDERA COUNTY 7.5-MINUTE SERIES





Produced by the United States Geological Survey North American Datum of 1983 (NAD83) World Geodetic System of 1984 (WGS84). Projection and 1 000-meter grid:Universal Transverse Mercator, Zone 12U\12T This map is not a legal document. Boundaries may be generalized for this map scale. Private lands within government reservations may not be shown. Obtain permission before entering private lands.

Imagery.NAIP, November 2015 - January 2016Roads.U.S.CensusBureau,2016Names.GNIS,1980Hydrography.NationalHydrographyDataset,1899 -2019Contours.NationalElevationDataset,2006Boundaries.Multiple sources; seemetadatafile2018 -2019PublicLandSurveySystemBLM,2018Wetlands.FWSNationalWetlandsInventory1984



NSN. 7643016376553 NGA REF NO. USGSX24K16168