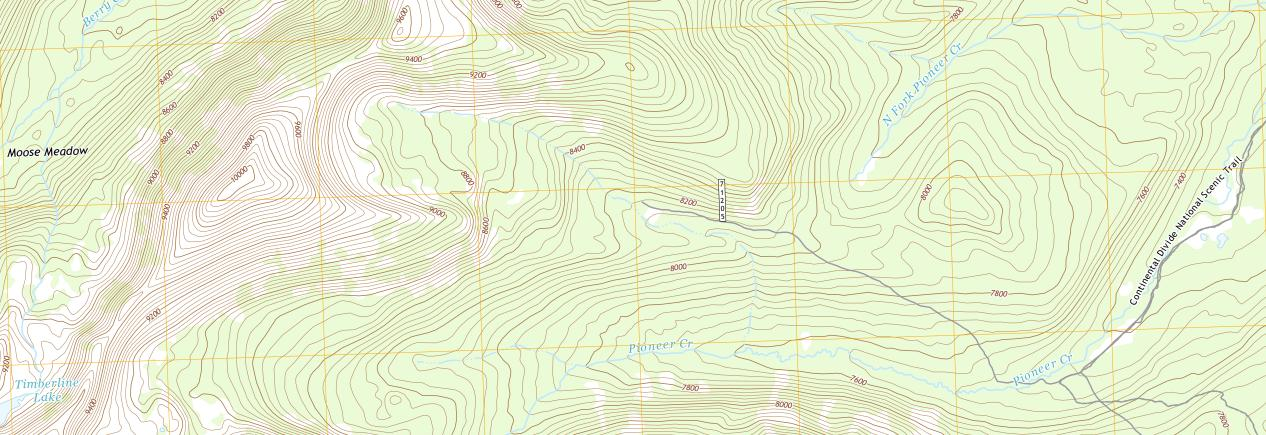
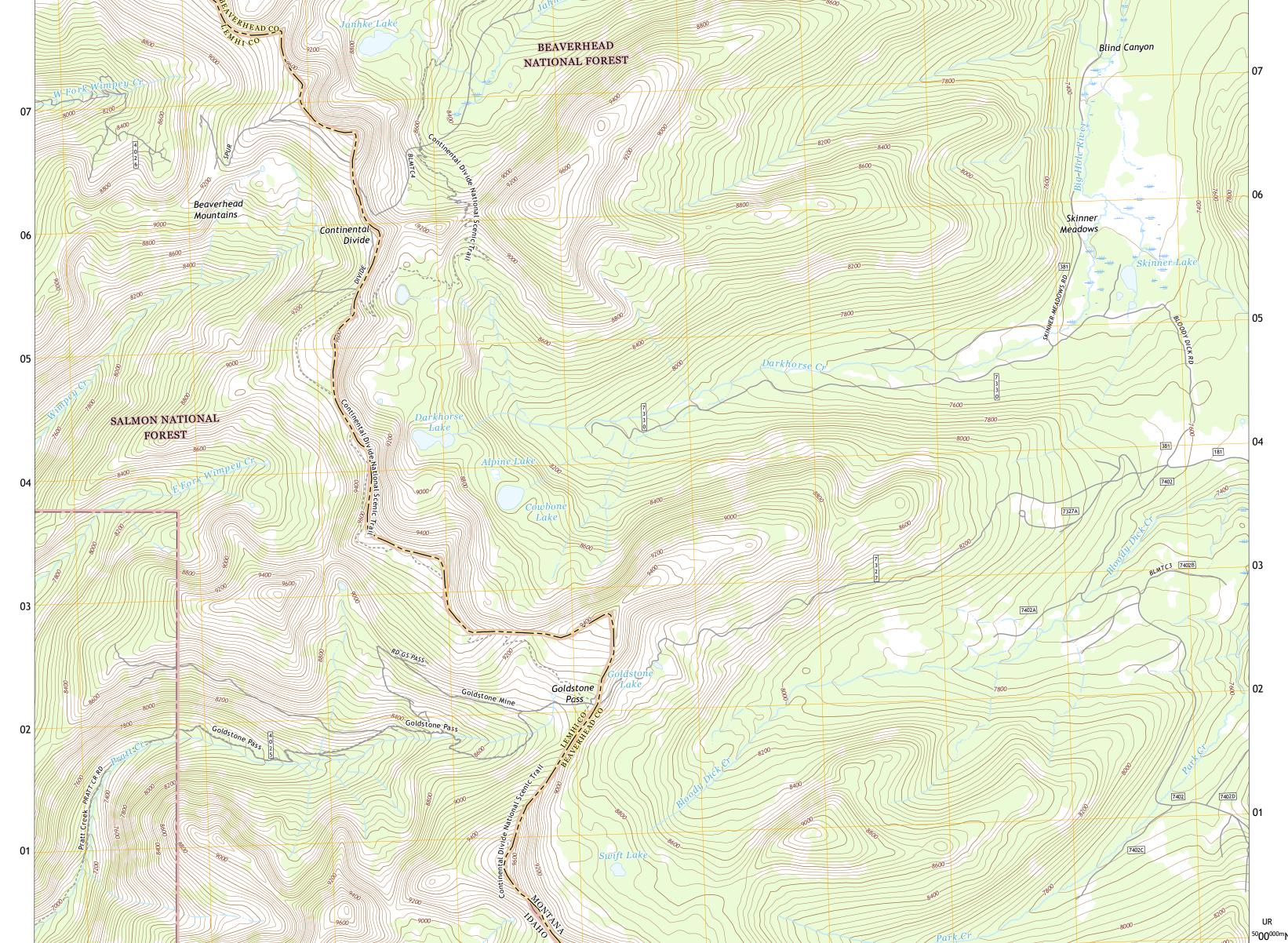


BLMTC4







Produced by the United States Geological Survey North American Datum of 1983 (NAD83) World Geodetic System of 1984 (WGS84). Projection and 1 000-meter grid:Universal Transverse Mercator, Zone 12T This map is not a legal document. Boundaries may be generalized for this map scale. Private lands within government reservations may not be shown. Obtain permission before entering private lands.


11

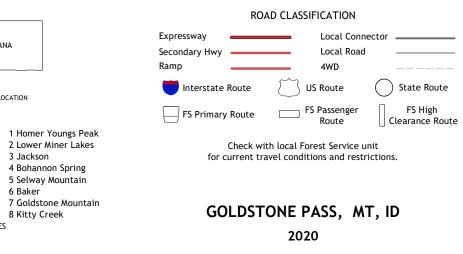
10

09

08

Imagery	NAIP, November 2015 - January 2018				
Roads	U.S.	Census	Bureau,	2016	U
Roads within US Forest Se	ervice Lands.		FSTopo	Data	
	with limite	ed Forest Se	rvice update	es, 2013	
Names			GNIS, 1978	3 - 2019	
Hydrography	National Hydro.	ography Dat	aset, 1899	- 2019	
Contours	National	Elevation D	ataset, 2002	- 2005	
BoundariesMultiple sour	rces; see m	etadata fil	e 2018 -	2019	
Public Land Survey System			BLM, 2018	- 2019	
WetlandsFWS Nation	nal Wetlands	Inventory	Not A	vailable	





3 Jackson

6 Baker

10

09

Fish Ranch Airport

NSN. 7 6 4 3 0 1 6 3 7 6 6 4 2 NGA REF NO. US GS X 2 4 K 1 7 6 5 2