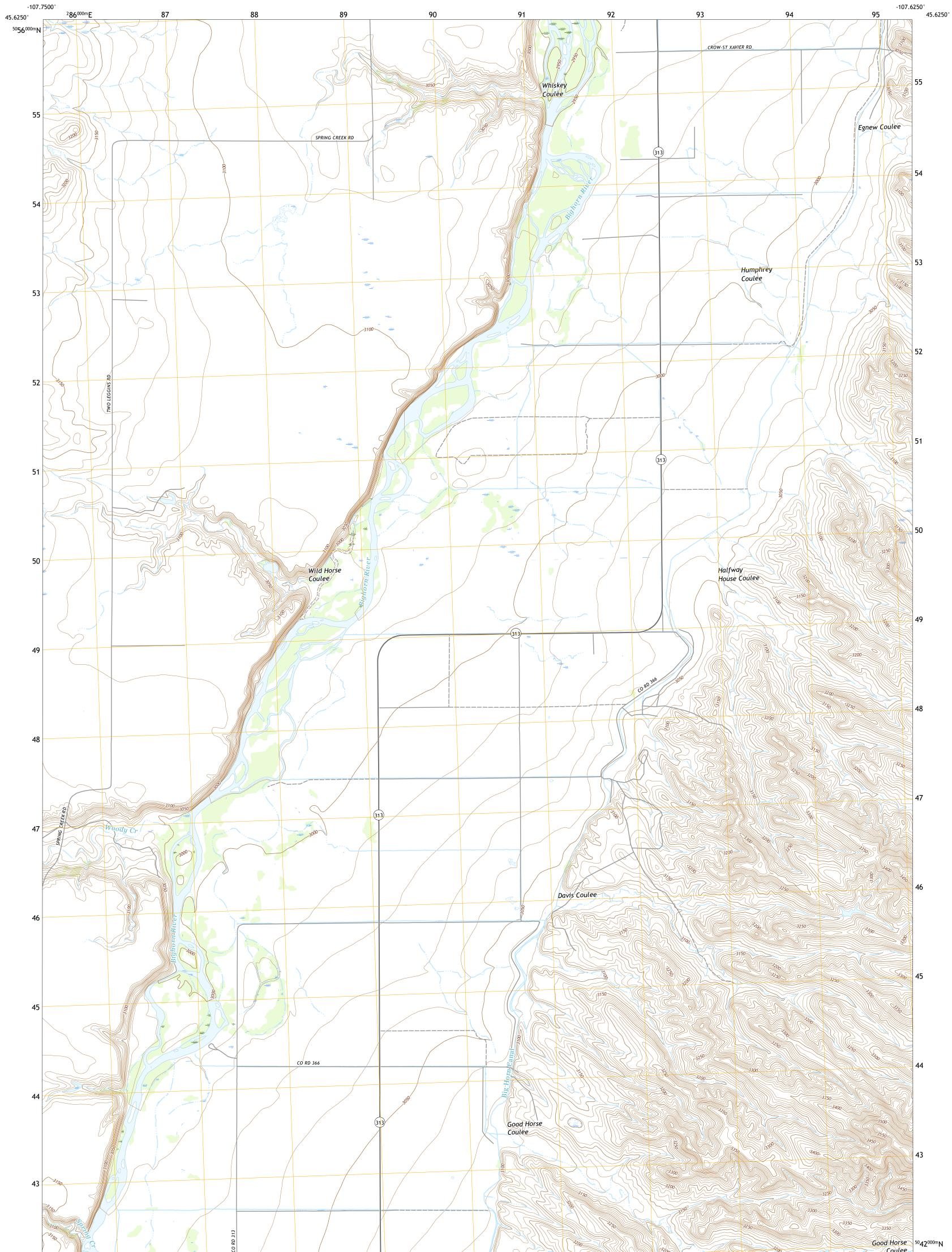


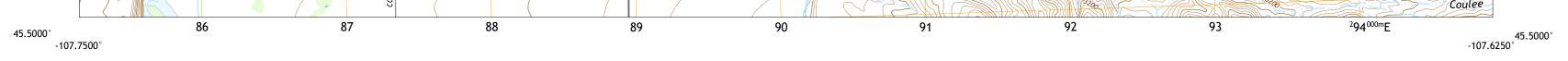
U.S. DEPARTMENT OF THE INTERIOR

U.S. GEOLOGICAL SURVEY



HARDIN SW QUADRANGLE MONTANA - BIG HORN COUNTY 7.5-MINUTE SERIES





Produced by the United States Geological Survey North American Datum of 1983 (NAD83) World Geodetic System of 1984 (WGS84). Projection and 1 000-meter grid:Universal Transverse Mercator, Zone 13T This map is not a legal document. Boundaries may be generalized for this map scale. Private lands within government reservations may not be shown. Obtain permission before entering private lands.

 Imagery.
 NAIP, June 2015 - November 2015

 Roads.
 U.S.
 Census
 Bureau,
 2016

 Names.
GNIS,
 1980

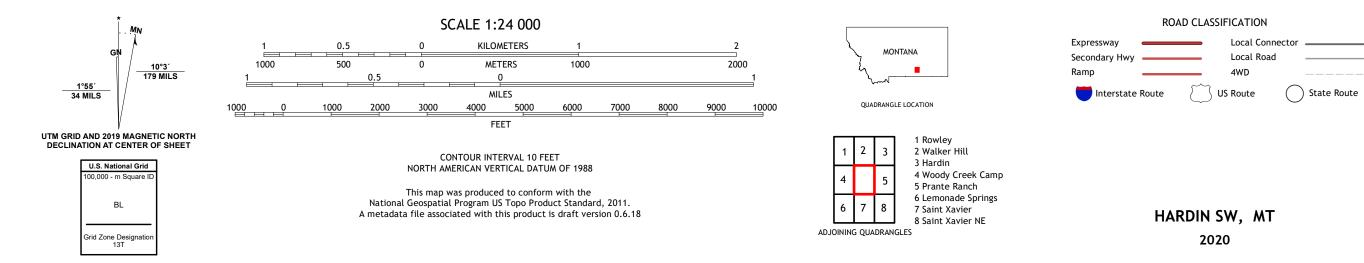
 Hydrography.
 National Hydrography Dataset,
 2003 - 2020

 Contours.
National Elevation Dataset,
 2009

 Boundaries.
Multiple sources; see metadata file 2018 - 2019

 Public Land Survey System.
BLM,
 2018

 Wetlands.
FWS
 National
 Wetlands
 Inventory
 1980



NSN. 7643016376728 NGA REF NO. US GS X 24 K 19301