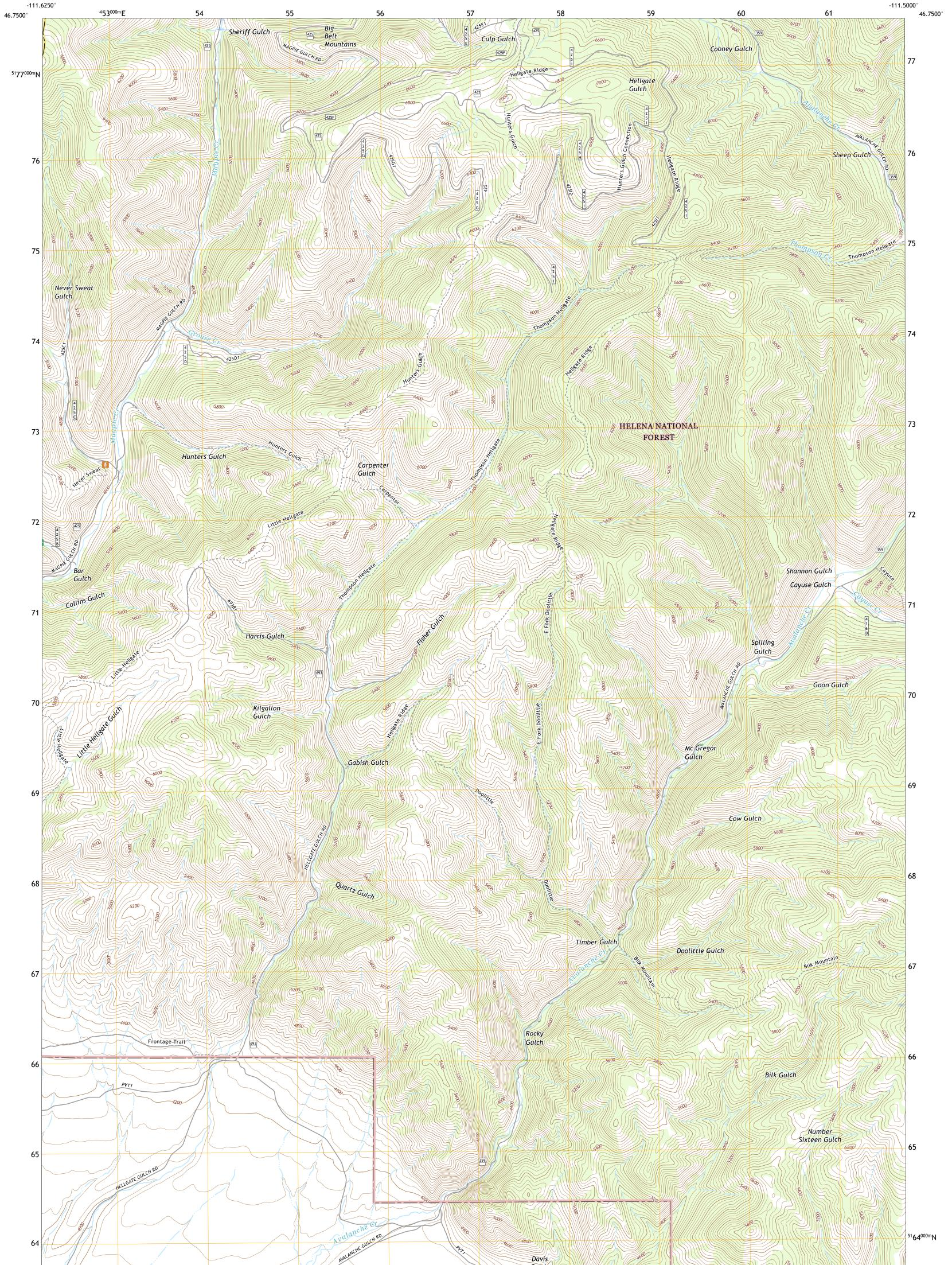
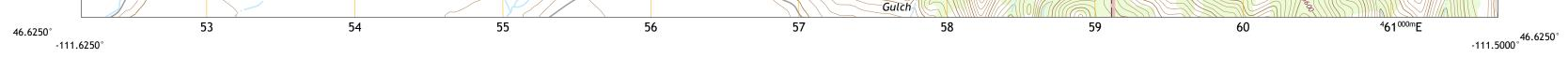


The National Map US Topo

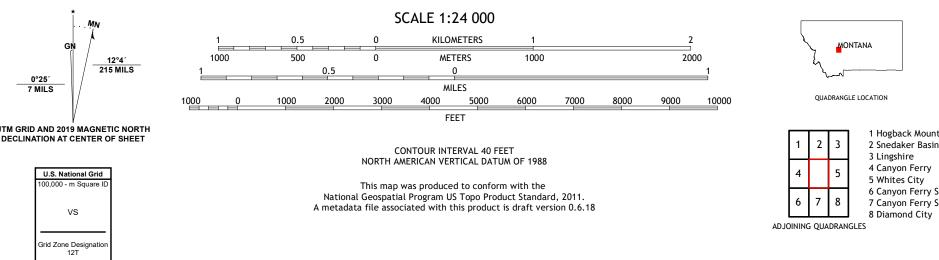
HELLGATE GULCH QUADRANGLE MONTANA 7.5-MINUTE SERIES






Produced by the United States Geological Survey North American Datum of 1983 (NAD83) World Geodetic System of 1984 (WGS84). Projection and 1 000-meter grid:Universal Transverse Mercator, Zone 12T This map is not a legal document. Boundaries may be generalized for this map scale. Private lands within government reservations may not be shown. Obtain permission before entering private lands. NAIP September 2015 - January 2016 Im

Imagery		NAIP, September 2015 - January 2016				
Roads		U.S.	Census	Bureau,	2016	UTM
Roads within	US Forest	Service Lands	5	FSTopo	Data	DE
		with limited Fo	rest Service u	pdates, 2013	- 2017	
Names				.GNIS, 1980	- 2020	
Hydrography		National Hydr	ography Data	iset, 1899 -	- 2019	
Contours		National	Elevation	Dataset,	2006	
Boundaries	Multiple	sources; see n	netadata fil	e 2018 -	2019	
		em		,	2018	
Wetlands	FWS N	ational Wetlands	Inventory	1984 -	2005	





3 Lingshire

