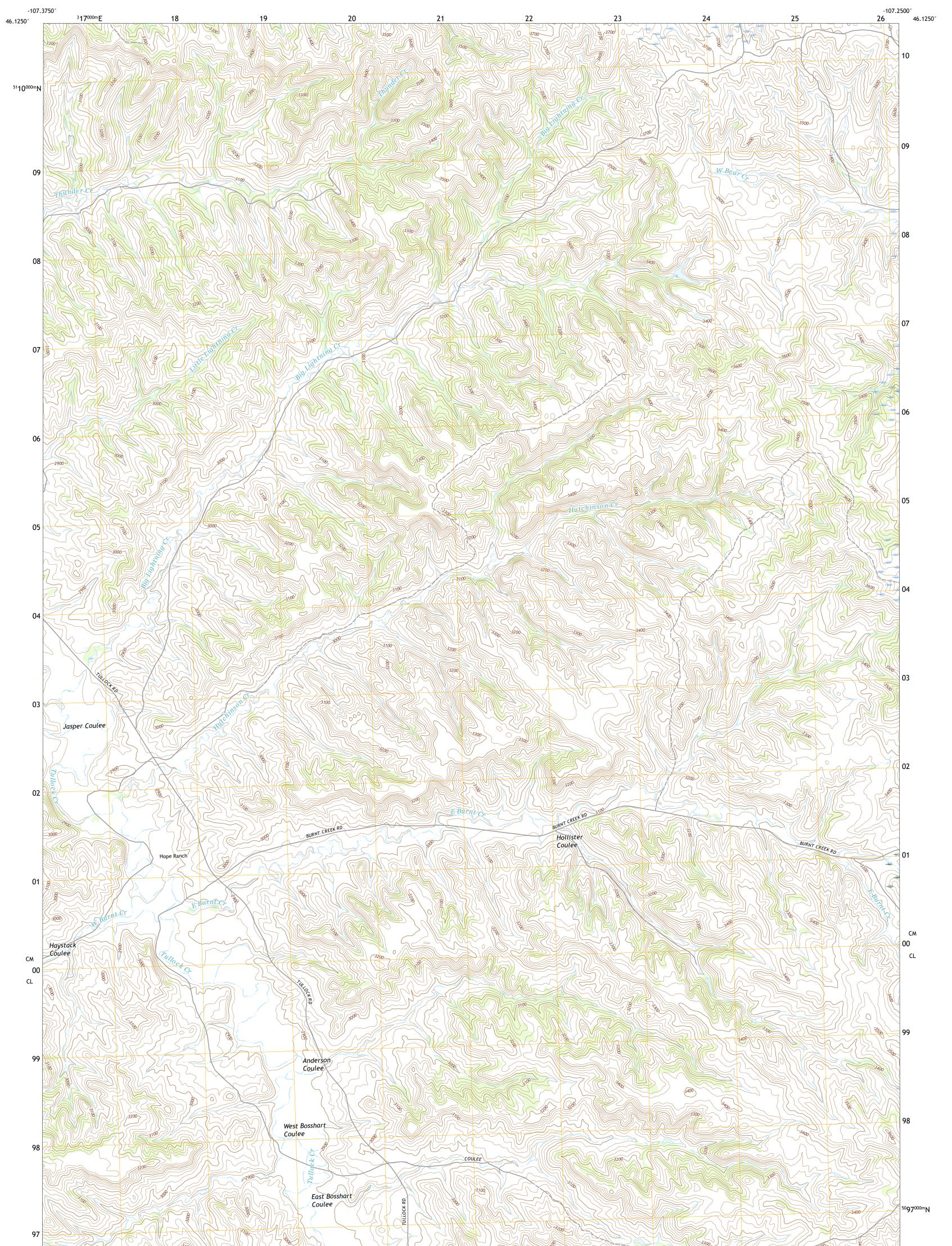
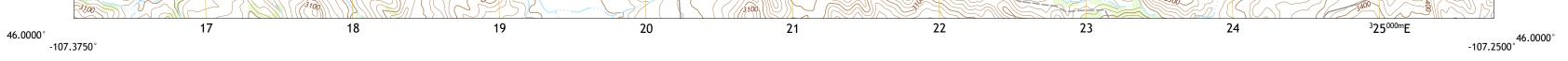


U.S. DEPARTMENT OF THE INTERIOR U.S. GEOLOGICAL SURVEY



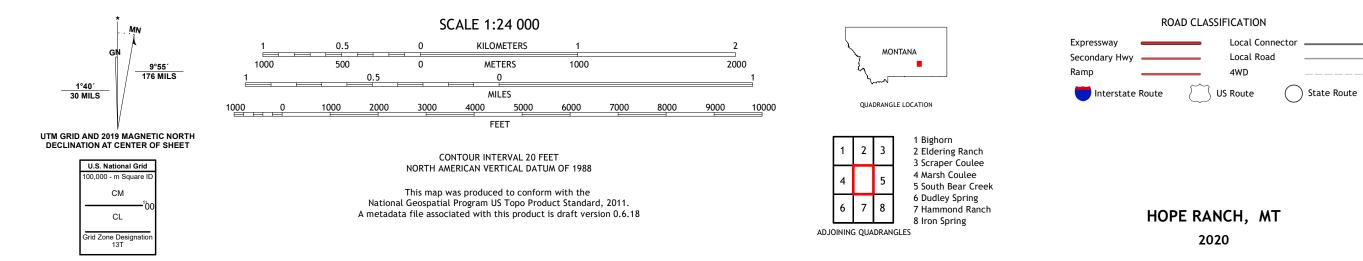
HOPE RANCH QUADRANGLE MONTANA - TREASURE COUNTY 7.5-MINUTE SERIES





Produced by the United States Geological Survey North American Datum of 1983 (NAD83) World Geodetic System of 1984 (WGS84). Projection and 1 000-meter grid:Universal Transverse Mercator, Zone 13T This map is not a legal document. Boundaries may be generalized for this map scale. Private lands within government reservations may not be shown. Obtain permission before entering private lands.

Imagery......NAIP, June 2015 - January 2016 Roads......ONIP, June 2015 - January 2016 Names.......GNIS, 1980 - 1997 Hydrography......GNIS, 1980 - 2019 Contours.....National Hydrography Dataset, 2003 - 2019 Contours.....National Elevation Dataset, 1999 - 2009 Boundaries.....Multiple sources; see metadata file 2018 - 2019 Public Land Survey System......BLM, 2018 Wetlands......BLM, 2018



NGA REF NO. USGSX24 K20967