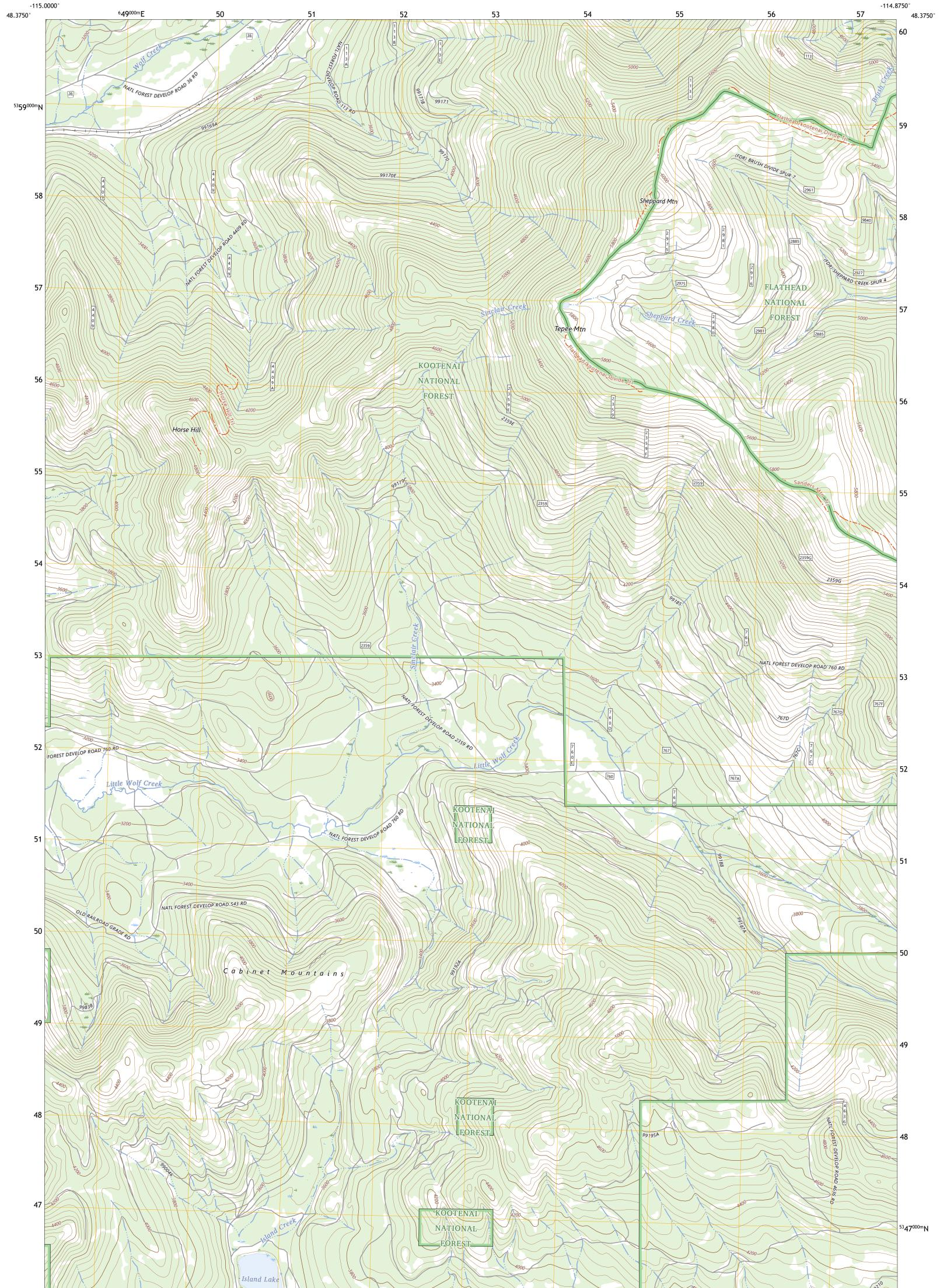



The National Map US Topo

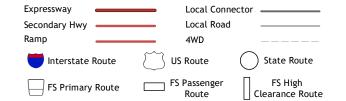
UTS STREET

HORSE HILL QUADRANGLE MONTANA - LINCOLN COUNTY 7.5-MINUTE SERIES





ROAD CLASSIFICATION



Check with local Forest Service unit for current travel conditions and restrictions.



1 Warland Peak

2 Bowen Lake 3 Dunsire Point

4 Wolf Prairie 5 Sylvia Lake

6 Deer Creek

7 Lynch Lake 8 Dahl Lake

2024

Produced by the United States Geological Survey North American Datum of 1983 (NAD83) World Geodetic System of 1984 (WGS84). Projection and 1 000-meter grid:Universal Transverse Mercator, Zone 11U This map is not a legal document. Boundaries may be generalized for this map scale. Private lands within government reservations may not be shown. Obtain permission before entering private lands.

