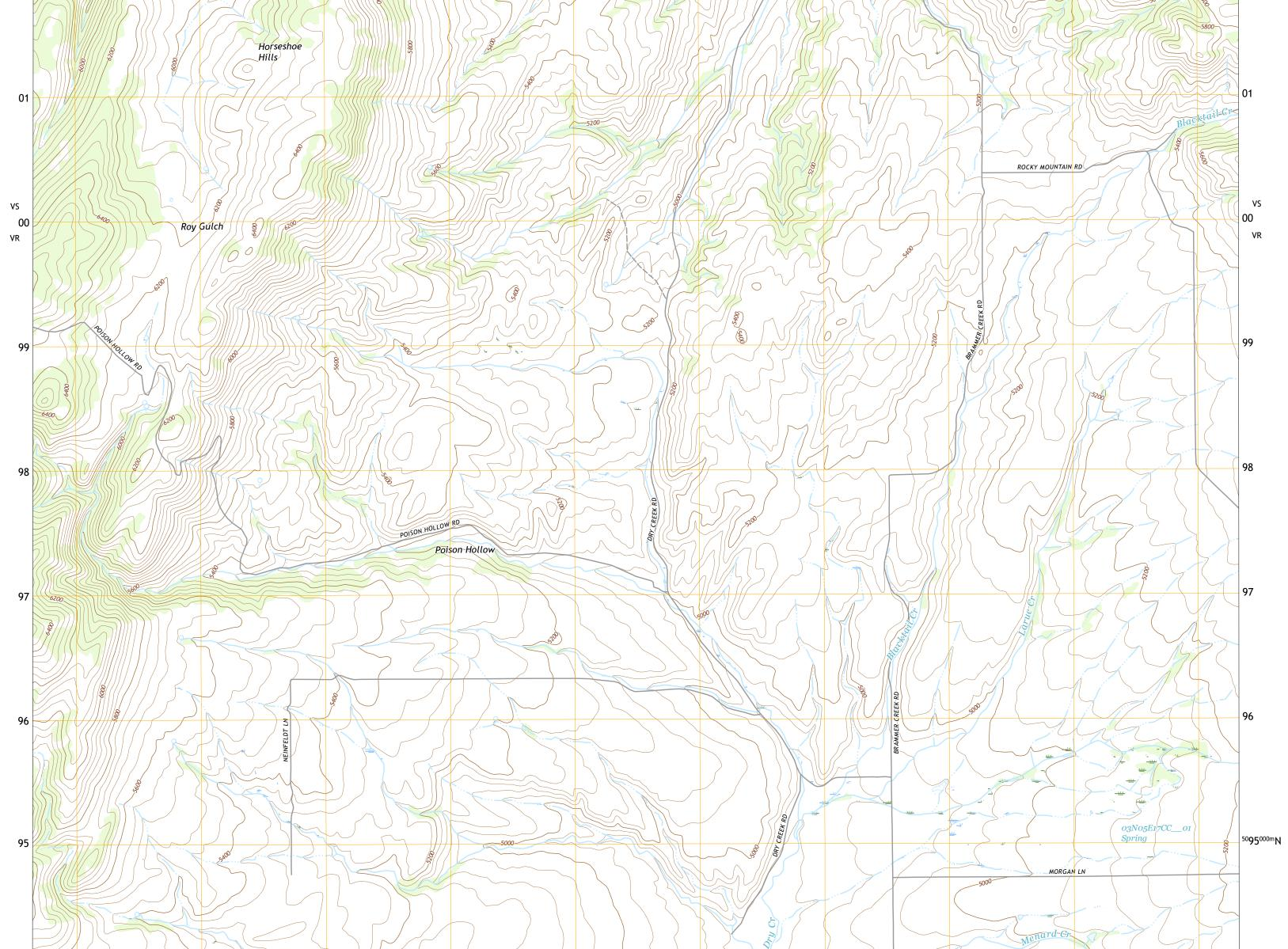


03






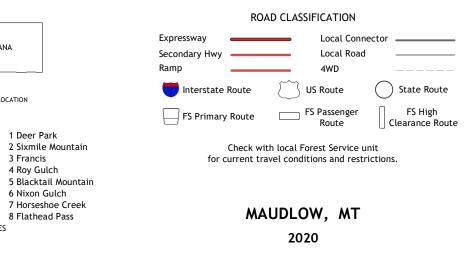
**Produced by the United States Geological Survey** North American Datum of 1983 (NAD83) World Geodetic System of 1984 (WGS84). Projection and 1 000-meter grid:Universal Transverse Mercator, Zone 12T This map is not a legal document. Boundaries may be generalized for this map scale. Private lands within government reservations may not be shown. Obtain permission before entering private lands.

03

02

Imagery......NAIP, July 2015 - November 2015 Roads......U.S. Census Bureau, 2016 Roads within US Forest Service Lands.......FSTopo Data with limited Forest Service updates, 2017 Names.......GNIS, 1980 - 2020 Hydrography......Sational Hydrography Dataset, 2002 - 2019 Contours.....National Elevation Dataset, 2005 Boundaries......Multiple sources; see metadata file 2018 - 2019 Public Land Survey System.......BLM, 2018 Wetlands......FWS National Wetlands Inventory 2005 - 2006





1 Deer Park

3 Francis 4 Roy Gulch

6 Nixon Gulch

## NSN. 7643016377249 NGA REF NO. USGSX24K28048