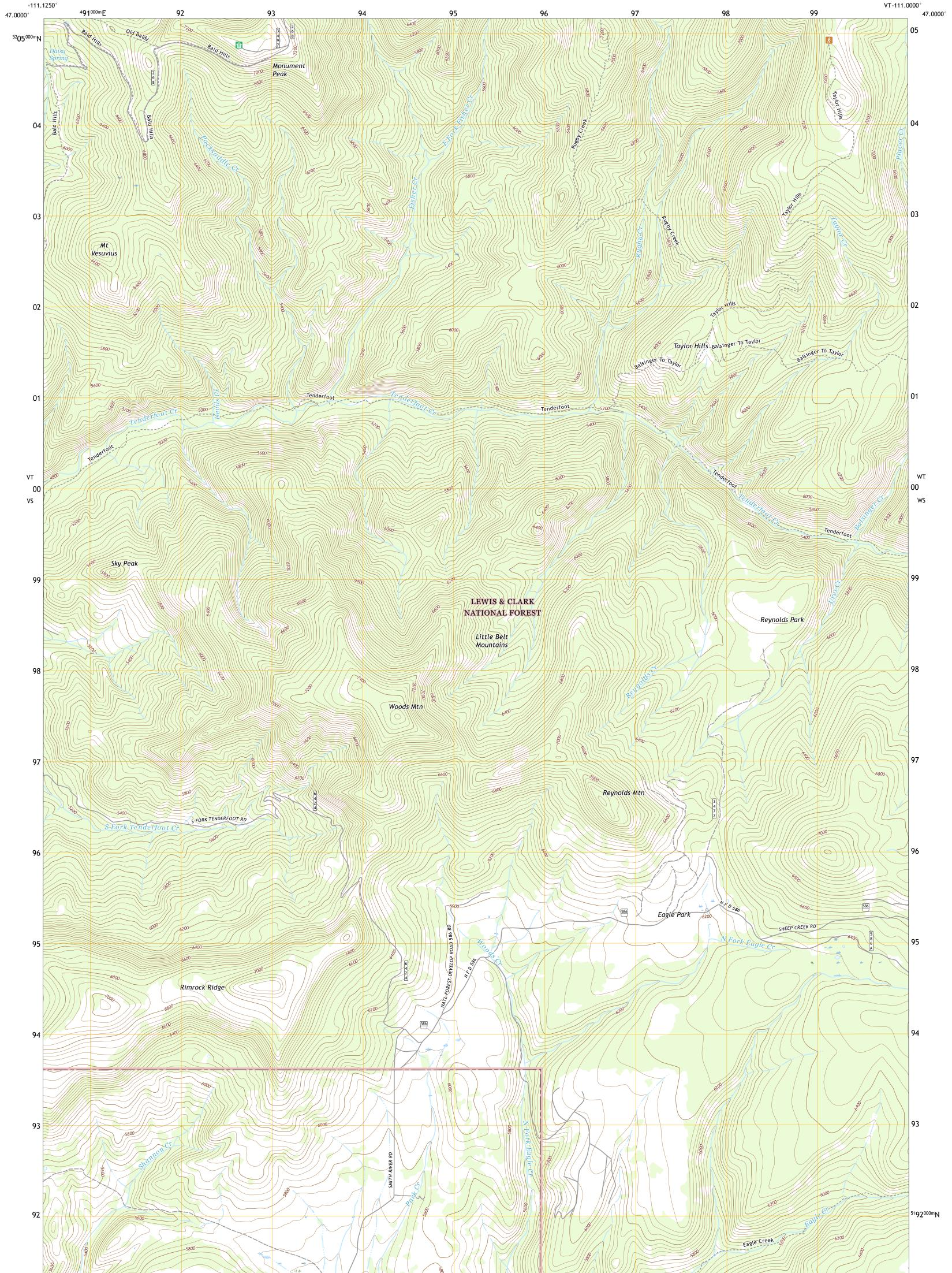




UTS STATE

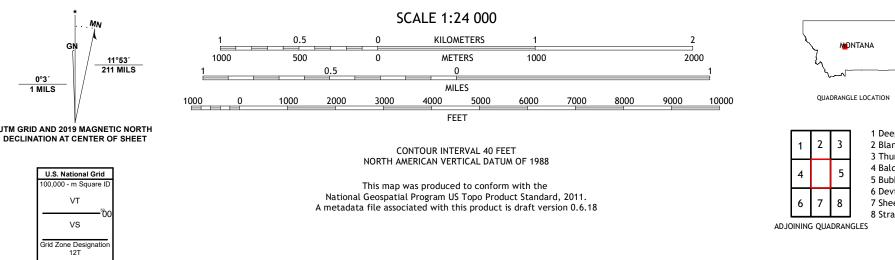
MONUMENT PEAK QUADRANGLE MONTANA - MEAGHER COUNTY 7.5-MINUTE SERIES

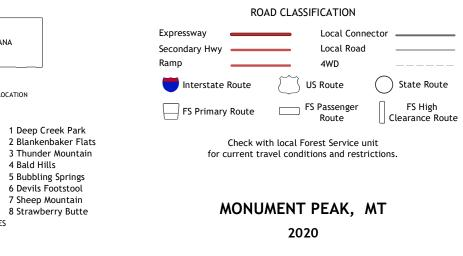




Produced by the United States Geological Survey North American Datum of 1983 (NAD83) World Geodetic System of 1984 (WGS84). Projection and 1 000-meter grid:Universal Transverse Mercator, Zone 12T This map is not a legal document. Boundaries may be generalized for this map scale. Private lands within government reservations may not be shown. Obtain permission before entering private lands.

Imagery	NA	IP, September	2015 - Janua	ry 2016	
Roads	U.S.	Census	Bureau,	2016	UT
Roads within US Forest S	Service Lands		FSTopo	Data	D
v	with limited For	est Service up	odates, 2013	- 2017	
Names			.GNIS, 1980	- 2020	
Hydrography	.National Hydr	ography Data	set, 2003 -	2019	
Contours	National	Elevation	Dataset,	2006	
BoundariesMultiple sour	rces; see m	etadata file	2018 -	2019	
Public Land Survey System.			BLM,	2018	
WetlandsFWS Nation	nal Wetlands	Inventory	1984 -	2005	





4 Bald Hills

NSN. 7643016377358 NGA REF NO. USGSX24K30050