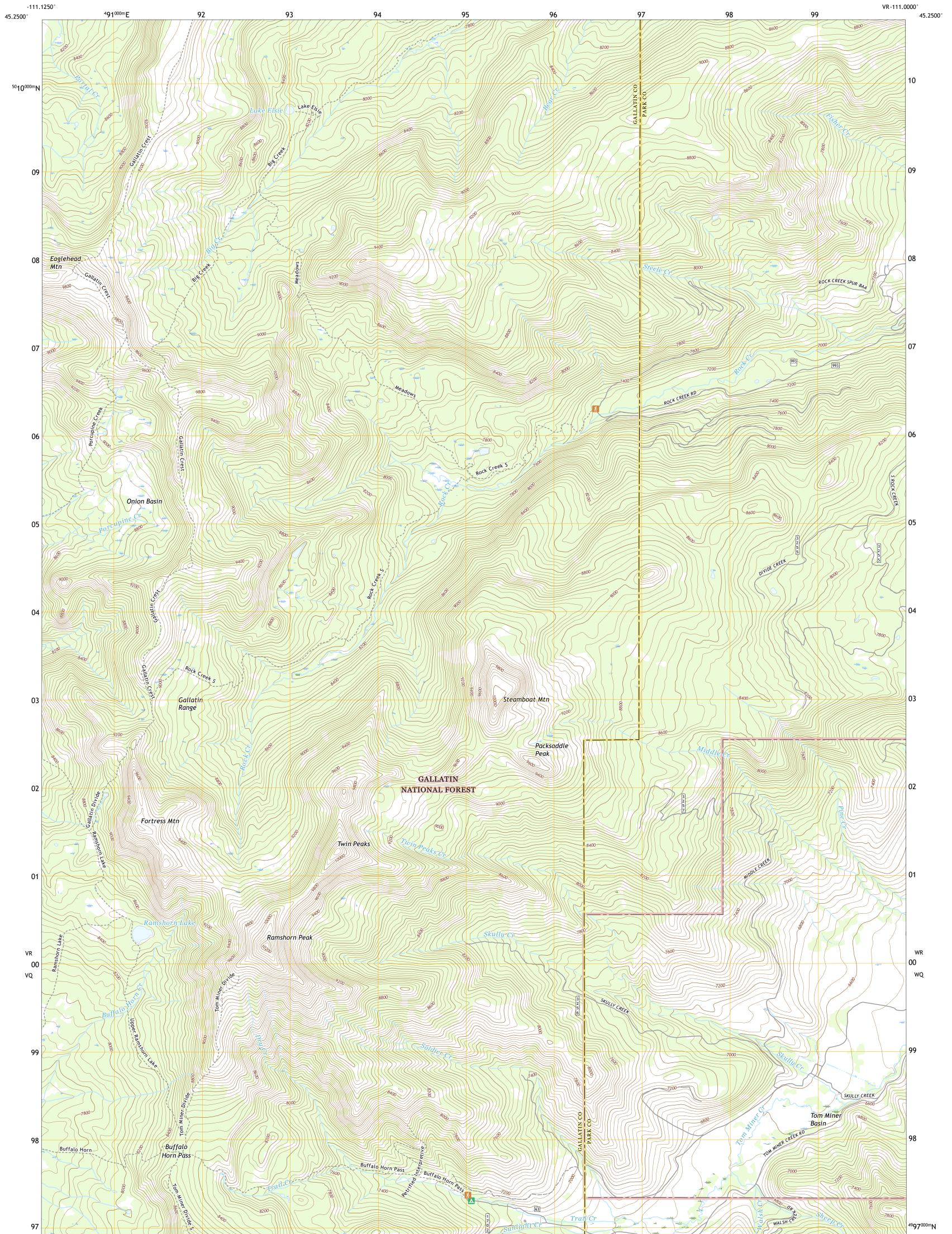
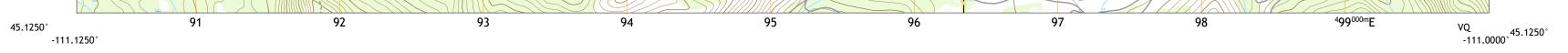


The National Map US Topo

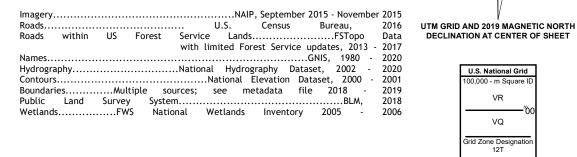
UTSIST STRUCT

RAMSHORN PEAK QUADRANGLE MONTANA 7.5-MINUTE SERIES



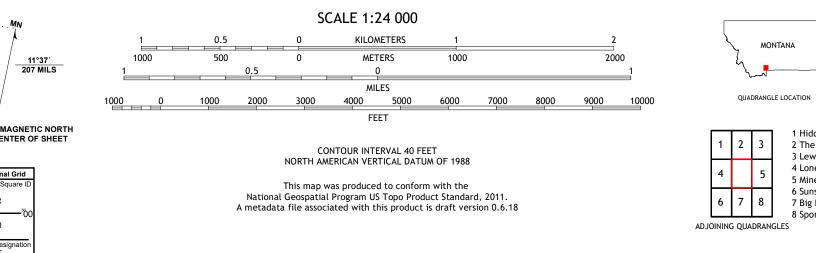


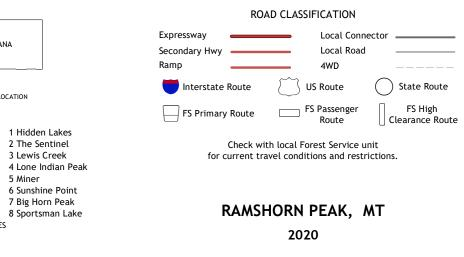
Produced by the United States Geological Survey North American Datum of 1983 (NAD83) World Geodetic System of 1984 (WGS84). Projection and 1 000-meter grid:Universal Transverse Mercator, Zone 12T This map is not a legal document. Boundaries may be generalized for this map scale. Private lands within government reservations may not be shown. Obtain permission before entering private lands.



GŅ

0°3′ 1 MILS





1 Hidden Lakes

2 The Sentinel

3 Lewis Creek

7 Big Horn Peak

5 Miner

