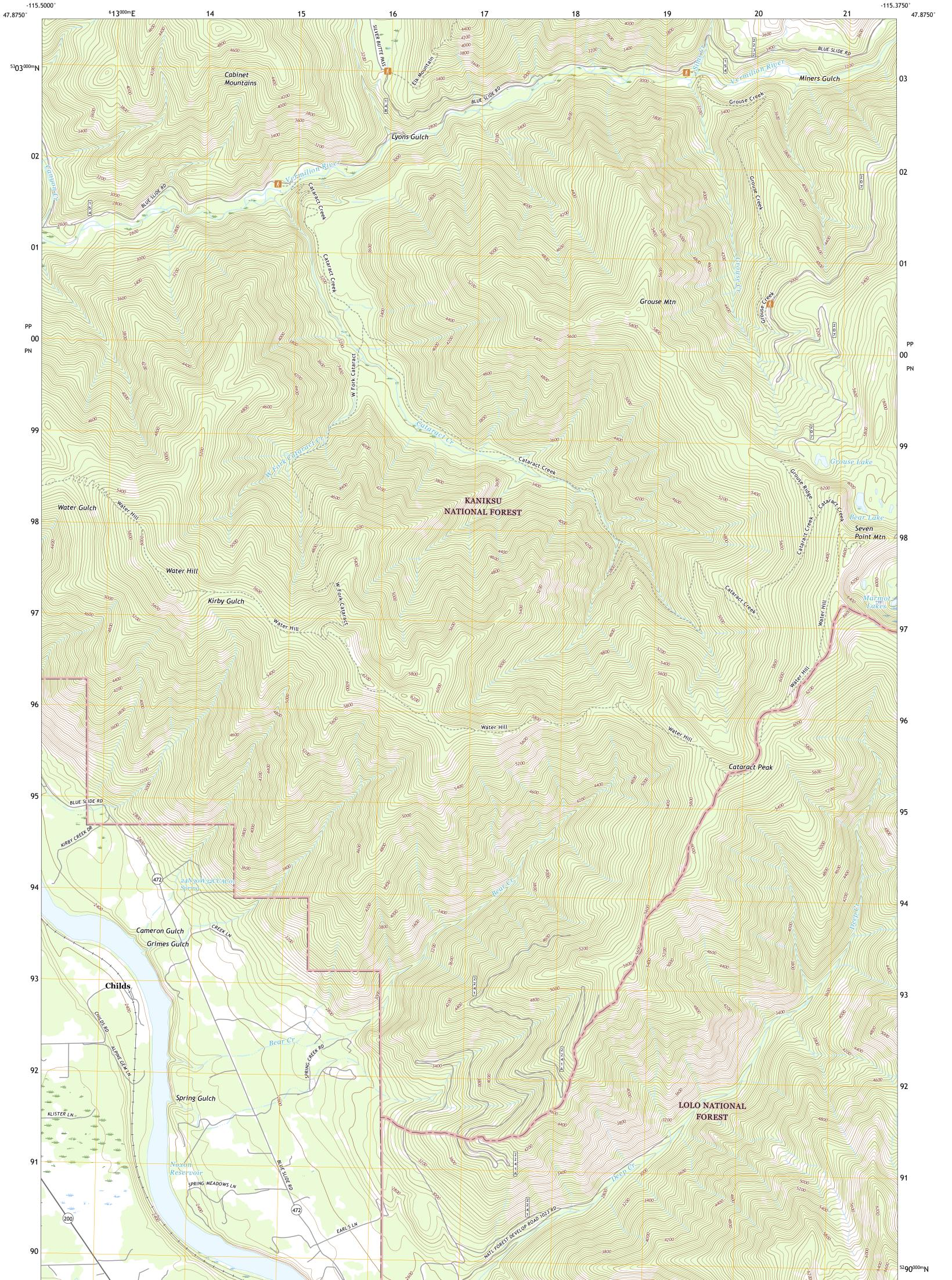


The National Map US Topo

ULS STORES


SEVEN POINT MOUNTAIN QUADRANGLE MONTANA - SANDERS COUNTY 7.5-MINUTE SERIES

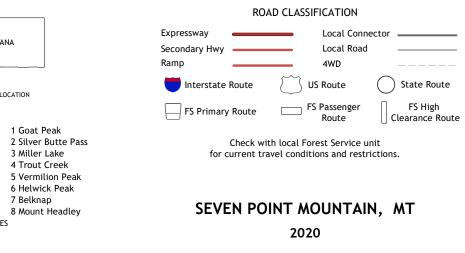




**Produced by the United States Geological Survey** North American Datum of 1983 (NAD83) World Geodetic System of 1984 (WGS84). Projection and 1 000-meter grid:Universal Transverse Mercator, Zone 11T This map is not a legal document. Boundaries may be generalized for this map scale. Private lands within government reservations may not be shown. Obtain permission before entering private lands.

Imagery		NAIP, September 2015 - January 2016					
Roads			U.S.	Census	Bureau,	2016	UTM
Roads within	US Forest	Service	Lands		FSTopo	Data	DEC
		with limi	ted Fores	t Service	updates, 201	3 - 2017	
Names					GNIS, 1980	) - 2020	
Hydrography		Nationa	l Hydrogi	aphy Da	ataset, 2002	- 2019	
Contours		N	lational E	levation	Dataset, 2003	- 2006	
Boundaries	Multiple	sources; s	see met	adata	file 2018	- 2019	
Public Land S	Survey Syste	em			BLM,	2018	
Wetlands	FWS	National	Wetla	inds	Inventory	2009	





3 Miller Lake 4 Trout Creek

7 Belknap

## NSN. 7 6 4 3 0 1 6 3 7 7 9 1 7 NGA REF NO. US GS X 2 4 K 4 0 6 3 4