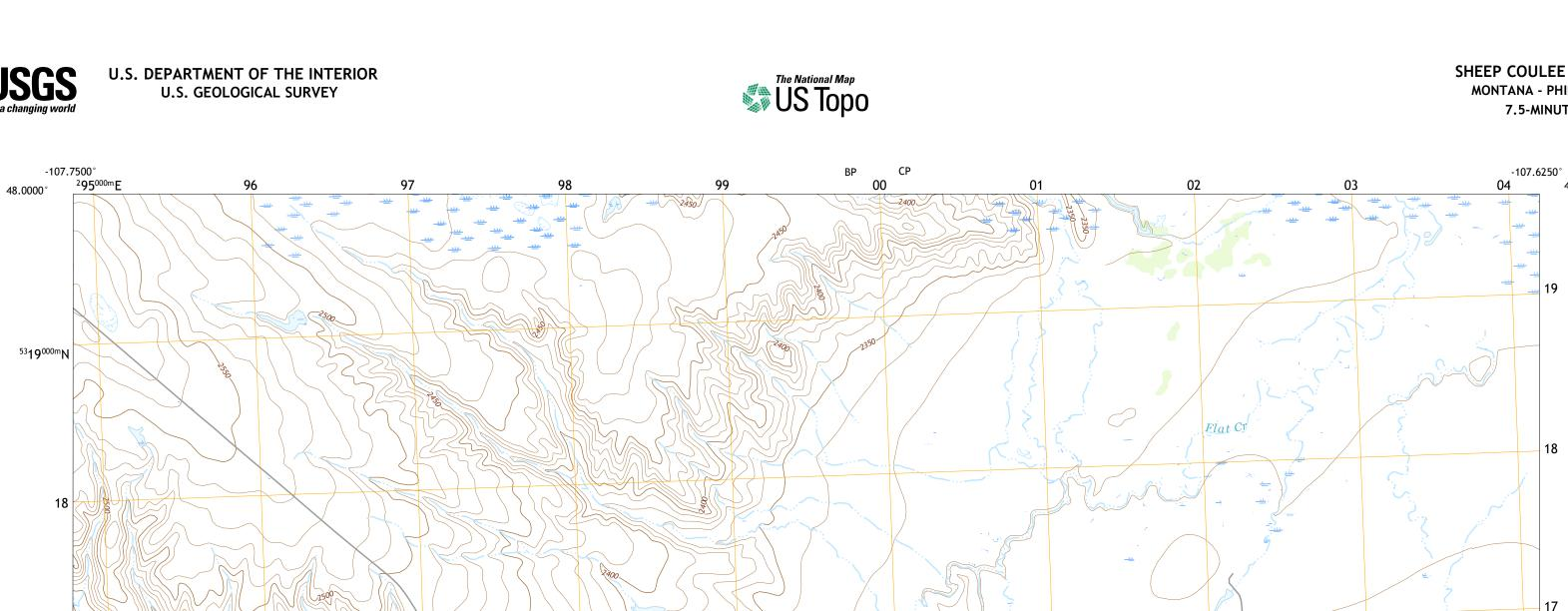
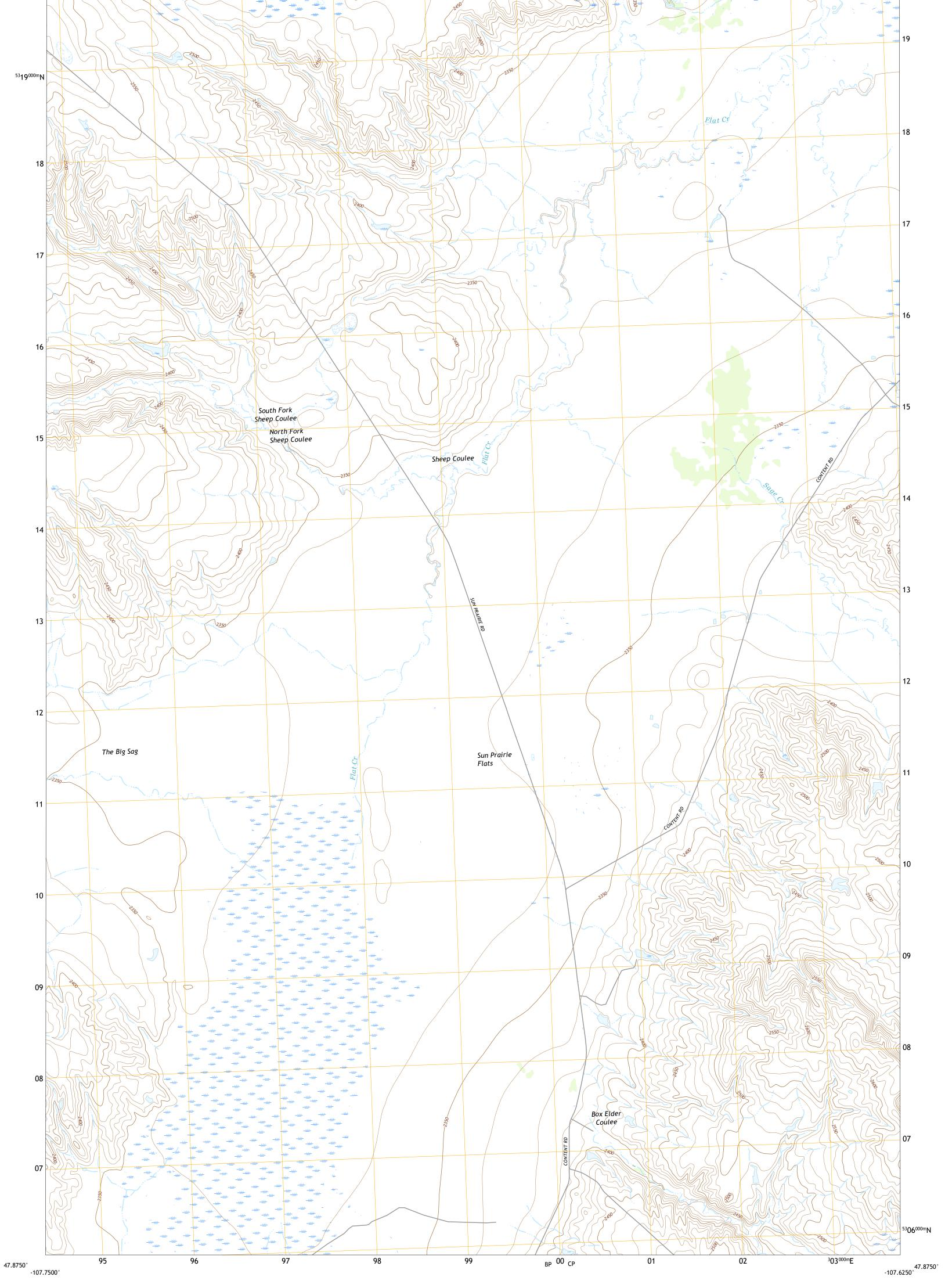

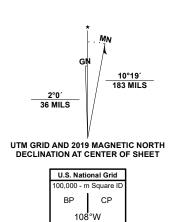
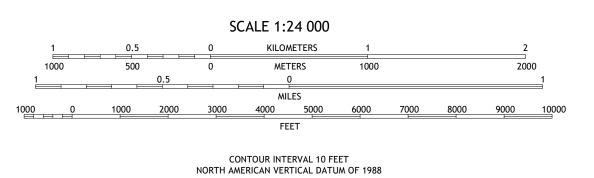
48.0000°



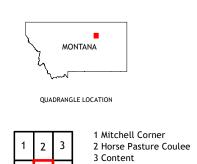








This map was produced to conform with the National Geospatial Program US Topo Product Standard, 2011. A metadata file associated with this product is draft version 0.6.18



ADJOINING QUADRANGLES

4 Whitcomb Lake 5 Buckley Lake

6 Stratton Reservoir 7 Sun Prairie 8 Coal Mine Hill

