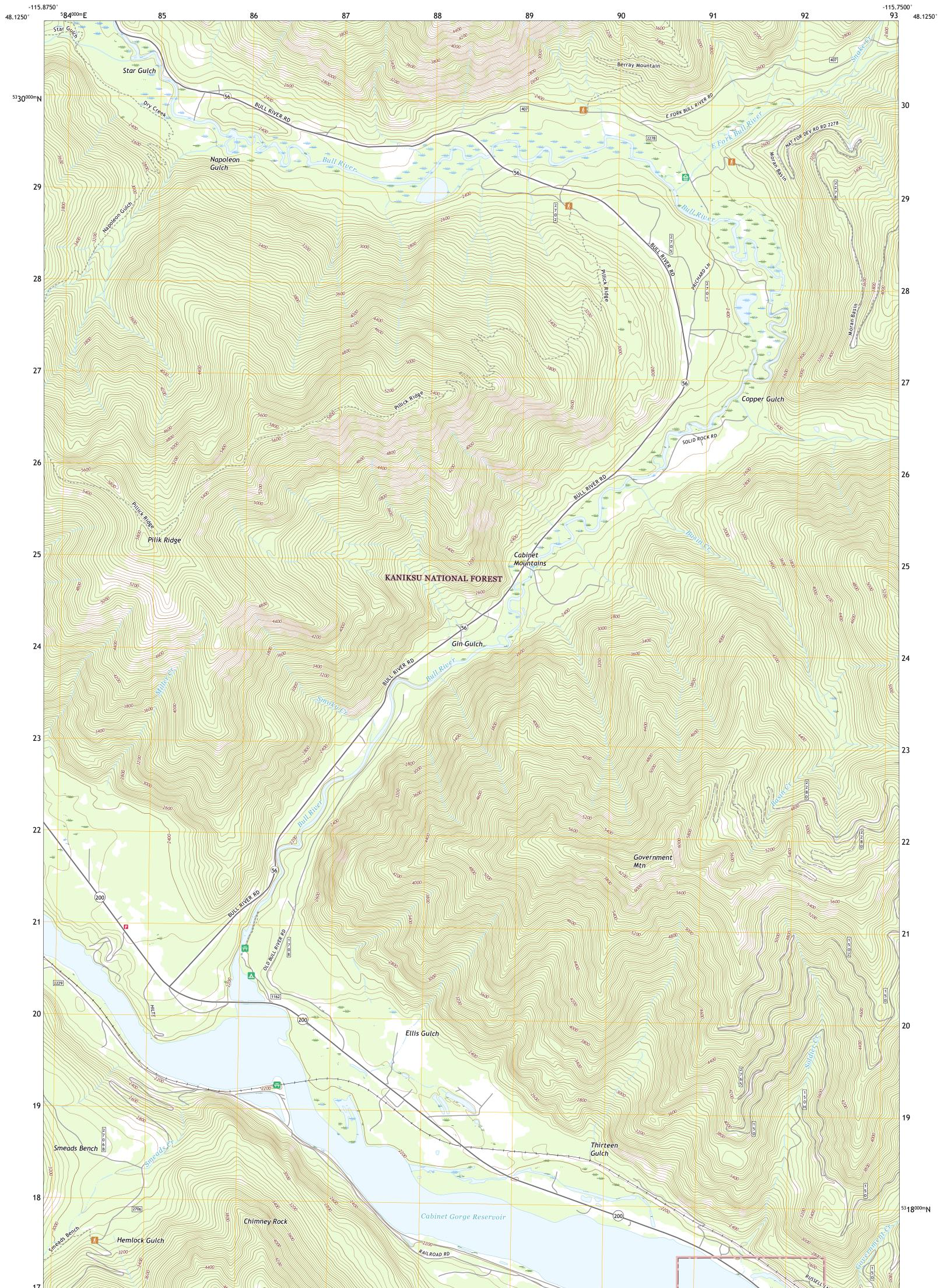


The National Map US Topo

ULS SEARCH

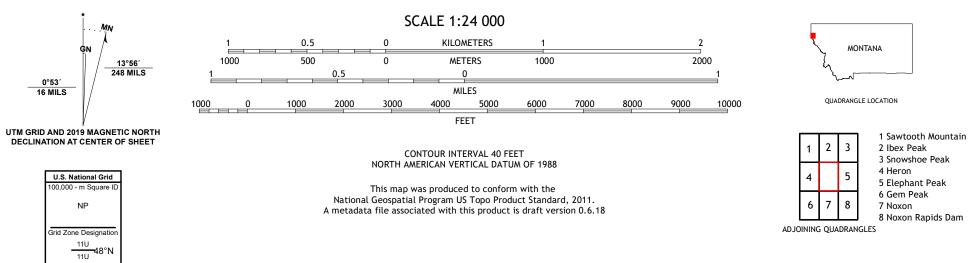
SMEADS BENCH QUADRANGLE MONTANA - SANDERS COUNTY 7.5-MINUTE SERIES

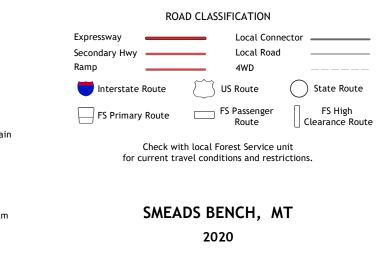




Produced by the United States Geological Survey North American Datum of 1983 (NAD83) World Geodetic System of 1984 (WGS84). Projection and 1 000-meter grid:Universal Transverse Mercator, Zone 11U\11T This map is not a legal document. Boundaries may be generalized for this map scale. Private lands within government reservations may not be shown. Obtain permission before entering private lands.

magery	NAIP,	Not	Available
Roads	U.S. Cen	sus Burea	u, 2016
Roads within US Forest Service	Lands	FS1	Topo Data
wi	th limited Fore	est Service up	dates, 2013
Names		GNIS,	1980 - 2020
HydrographyNatio	nal Hydrograph	ny Dataset, 2	002 - 2019
Contours	National Eleva	ation Dataset,	2003 - 2012
BoundariesMultiple sources;	see metadat	ta file 201	8 - 2019
Public Land Survey System			BLM, 2018
WetlandsFWS National	Wetlands	Inventor	v 2009





NSN. 7 6 4 3 0 1 6 3 7 7 9 8 8 NGA REF NO. USGSX24 K7 1 6 3 3