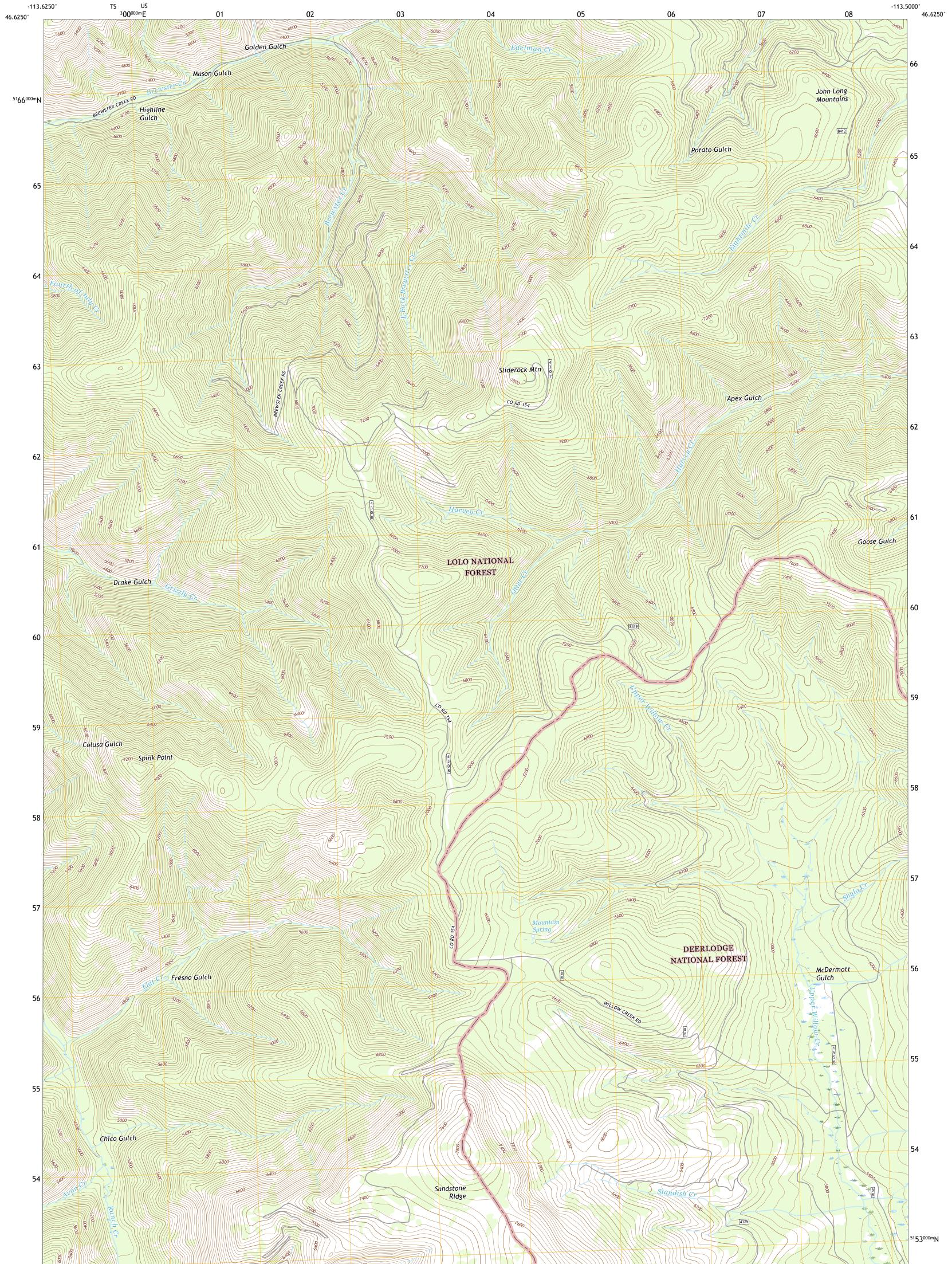


SPINK POINT QUADRANGLE MONTANA - GRANITE COUNTY 7.5-MINUTE SERIES





**Produced by the United States Geological Survey** North American Datum of 1983 (NAD83) World Geodetic System of 1984 (WGS84). Projection and 1 000-meter grid:Universal Transverse Mercator, Zone 12T This map is not a legal document. Boundaries may be generalized for this map scale. Private lands within government reservations may not be shown. Obtain permission before entering private lands.

 Imagery......NAIP, November 2015 - January 2016

 Roads.....U.S.
 Census

 Bureau,
 Not

 Available

 Roads
 Within

 US
 Census

 Bureau,
 Not

 Available

 Roads
 Within

 Within
 US

 Forest
 Service

 Lands
 Service

 With limited
 Forest

 Service
 Use

 Names
 GNIS, 1980 - 2020

 Hydrography
 Dataset, 2002 - 2019

 Contours
 National

 Hydrography
 Dataset, 2002 - 2019

 Contours
 Multiple

 Soundaries
 Multiple


 Sources;
 see

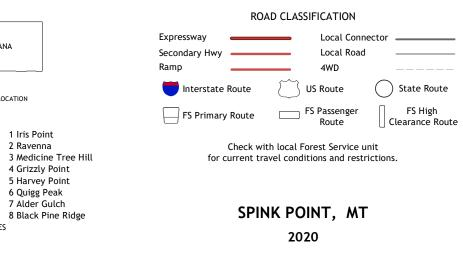
 Multiple
 Survey

 System
 BLM, 2018

 Wetlands
 Inventory

 Wetlands
 Inventory





## NSN. 7 6 4 3 0 1 6 3 7 8 0 2 8 NGA REF NO. US GSX 2 4 K 4 2 5 0 2