
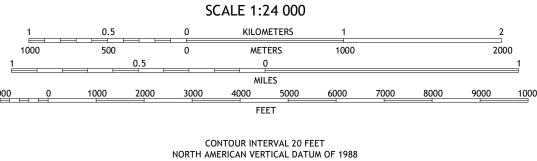




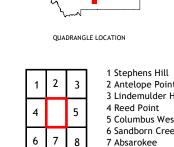
North American Datum of 1983 (NAD83) World Geodetic System of 1984 (WGS84). Projection and 1 000-meter grid:Universal Transverse Mercator, Zone 12T



Grid Zone Designation



This map was produced to conform with the National Geospatial Program US Topo Product Standard, 2011. A metadata file associated with this product is draft version 0.6.18



MONTANA

Secondary Hwy -

Interstate Route

Ramp

Local Connector —

State Route

Local Road

4WD

US Route