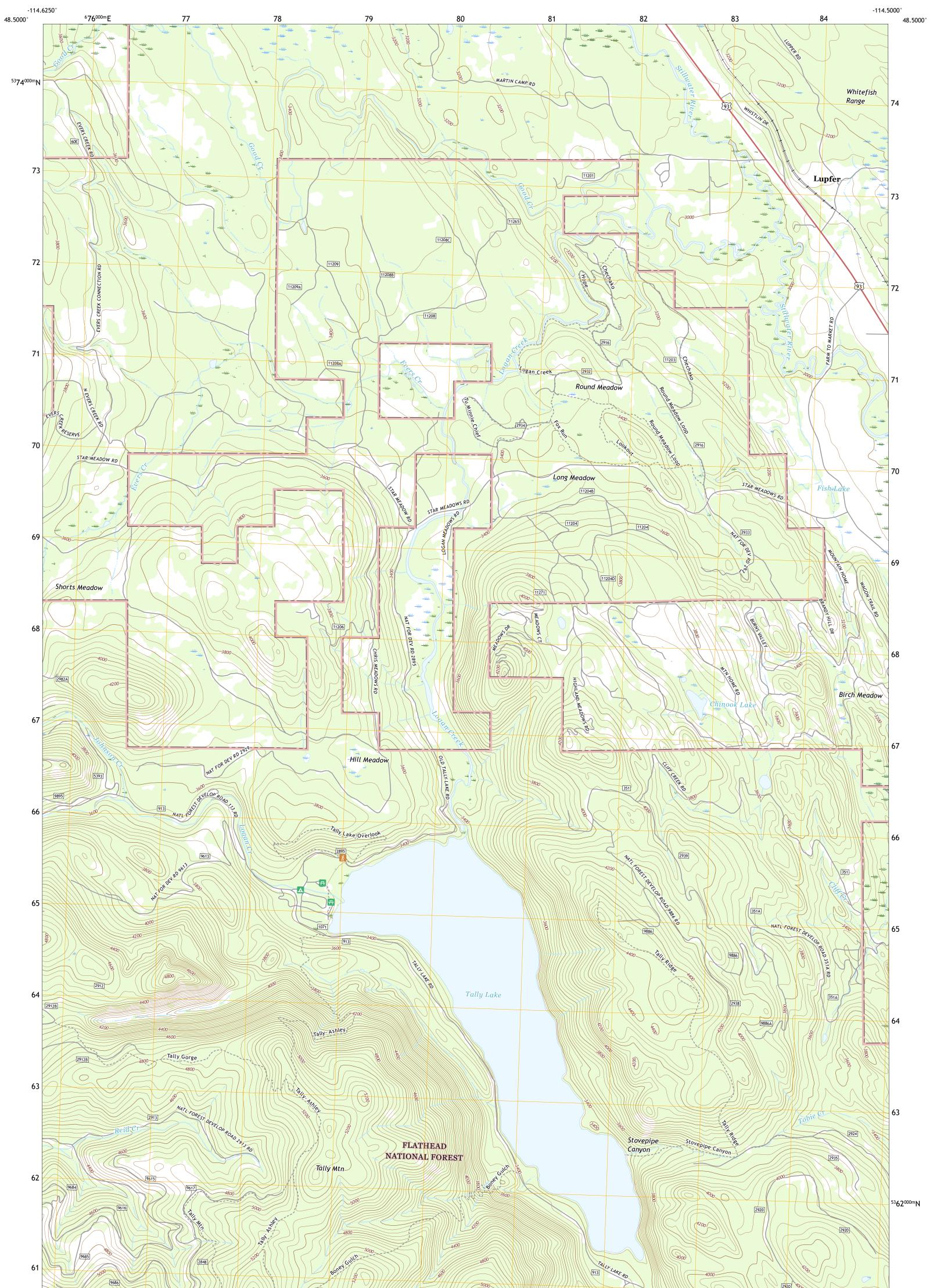


U.S. DEPARTMENT OF THE INTERIOR U.S. GEOLOGICAL SURVEY




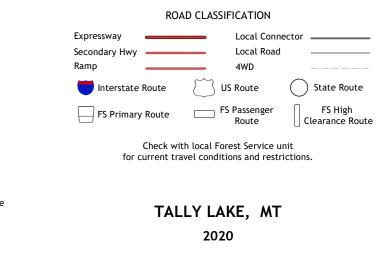
DUEST SERVICE

TALLY LAKE QUADRANGLE MONTANA - FLATHEAD COUNTY 7.5-MINUTE SERIES









NSN. 7643016378140 NGA REF NO. USGSX24K44238