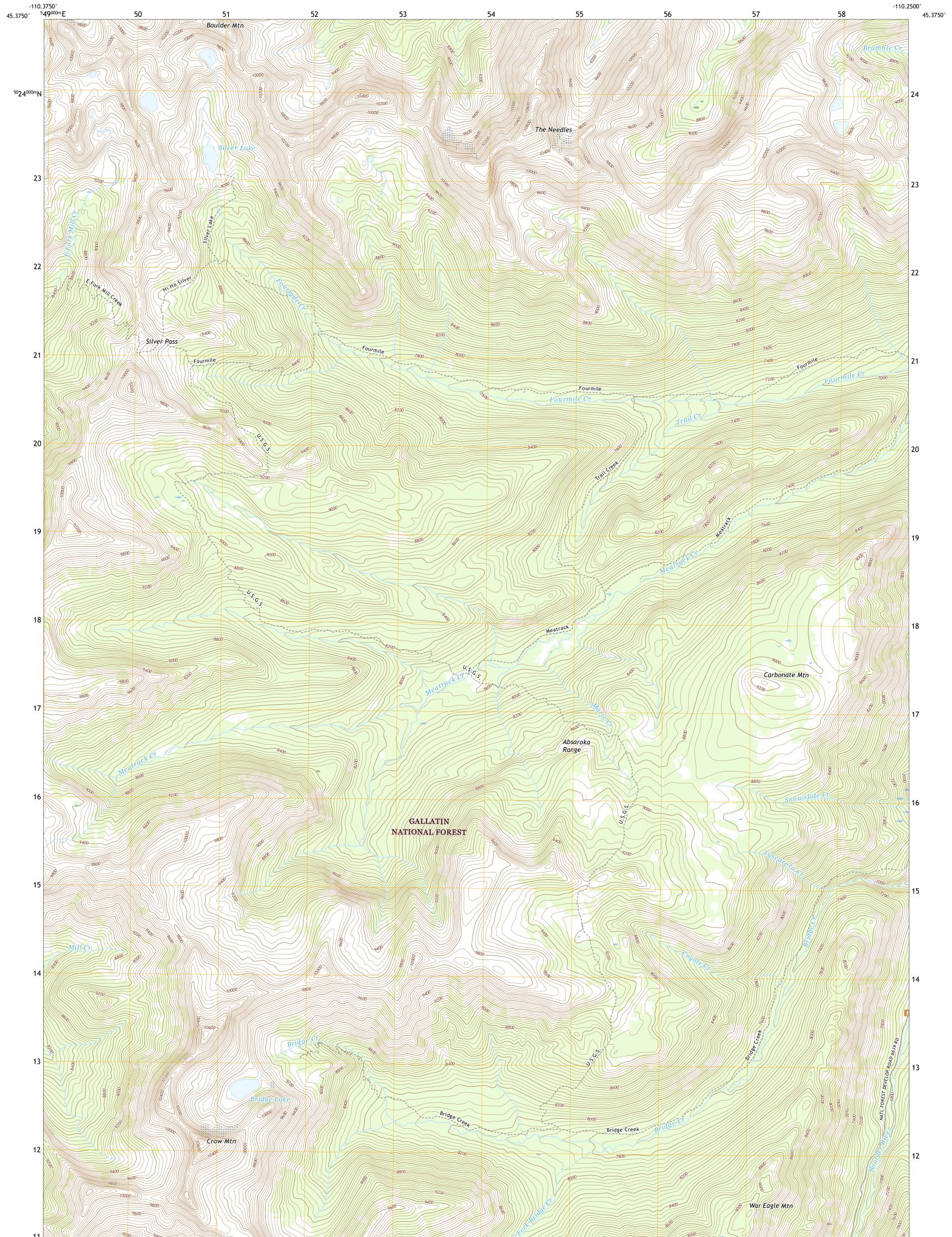




USS STREET


THE NEEDLES QUADRANGLE MONTANA - PARK COUNTY 7.5-MINUTE SERIES

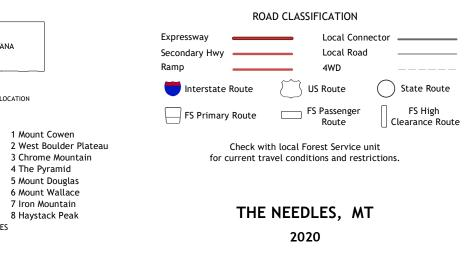




Produced by the United States Geological Survey North American Datum of 1983 (NAD83) World Geodetic System of 1984 (WGS84). Projection and 1 000-meter grid:Universal Transverse Mercator, Zone 12T This map is not a legal document. Boundaries may be generalized for this map scale. Private lands within government reservations may not be shown. Obtain permission before entering private lands.

Imagery	NAIP, August 2015 - November 2015
Roads	U.S. Census Bureau, Not Available
Roads within US Forest	Service LandsFSTopo Data
	with limited Forest Service updates, 2013
Names	GNIS, 1980 - 2020
Hydrography	National Hydrography Dataset, 2002 - 2019
Contours	National Elevation Dataset, 1999 - 2001
BoundariesMultiple	sources; see metadata file 2019
Public Land Survey System	nBLM, 2018
Wetlands EWS Nat	tional Wetlands Inventory 1984 - 2005





4 The Pyramid

5 Mount Douglas

6 Mount Wallace

7 Iron Mountain

8 Haystack Peak

NSN. 7 6 4 3 0 1 6 3 7 8 1 6 4 1 5 4 NGA REF NO. US GS X 2 4 K 4 4 7 5 4