
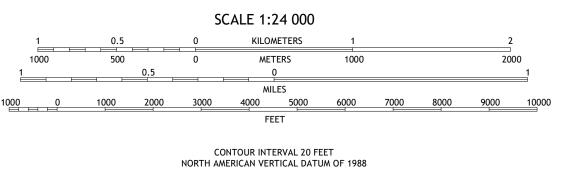


Produced by the United States Geological Survey

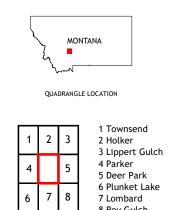


VS

Grid Zone Designati 12T



This map was produced to conform with the National Geospatial Program US Topo Product Standard, 2011. A metadata file associated with this product is draft version 0.6.18



ADJOINING QUADRANGLES

8 Roy Gulch

