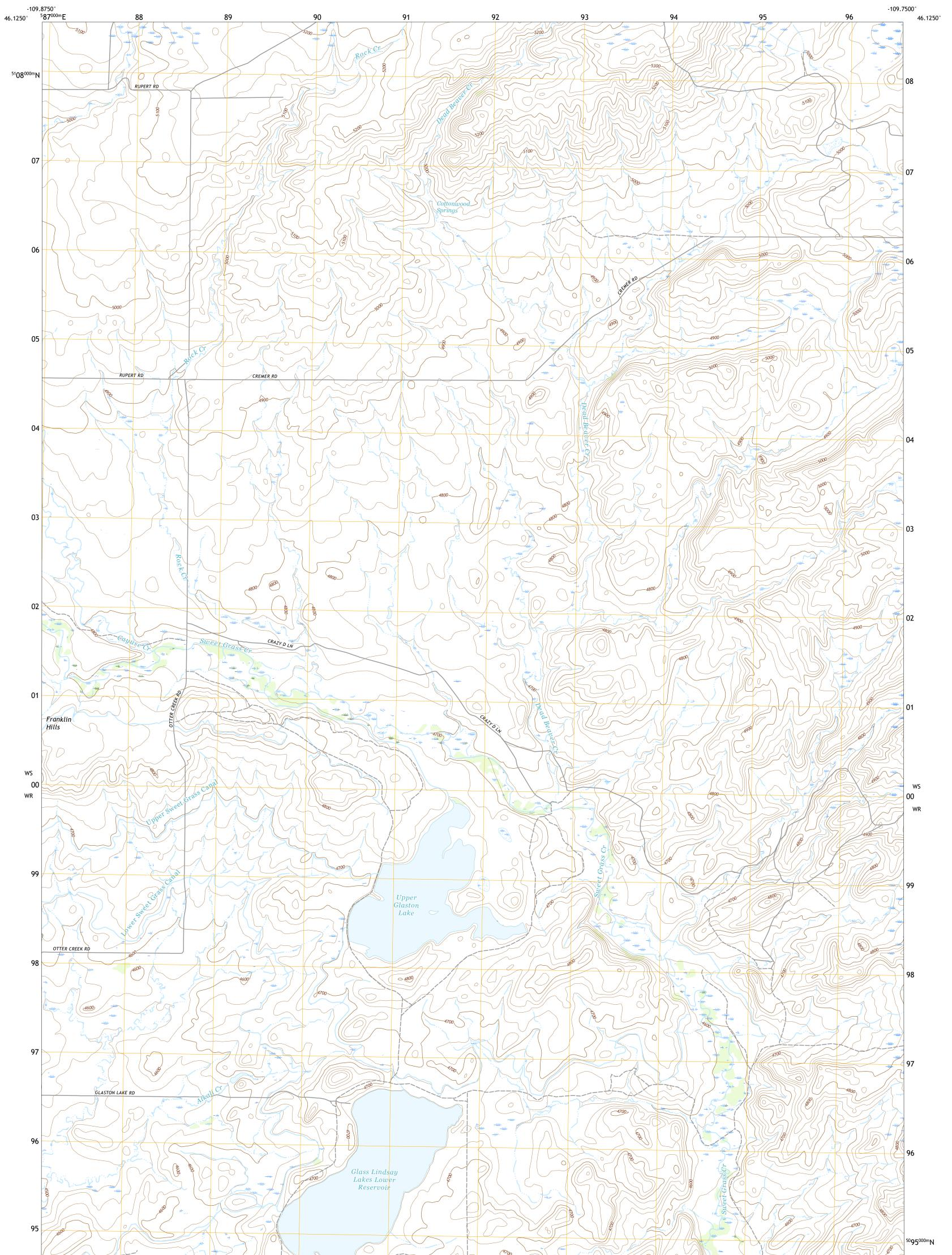
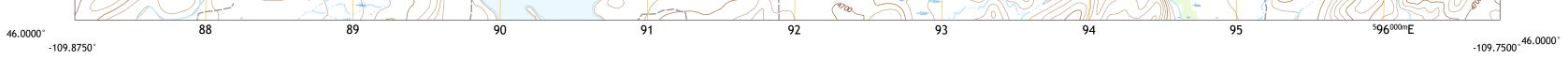


U.S. DEPARTMENT OF THE INTERIOR U.S. GEOLOGICAL SURVEY



UPPER GLASTON LAKE QUADRANGLE MONTANA - SWEET GRASS COUNTY 7.5-MINUTE SERIES





Produced by the United States Geological Survey North American Datum of 1983 (NAD83) World Geodetic System of 1984 (WGS84). Projection and 1 000-meter grid:Universal Transverse Mercator, Zone 12T This map is not a legal document. Boundaries may be generalized for this map scale. Private lands within government reservations may not be shown. Obtain permission before entering private lands.

 Imagery......NAIP, July 2015 - November 2015

 Roads......NAIP, July 2015 - November 2015

 Roads......Naional Bureau, 2016

 Names......GNIS, 1994 - 2019

 Hydrography......Say

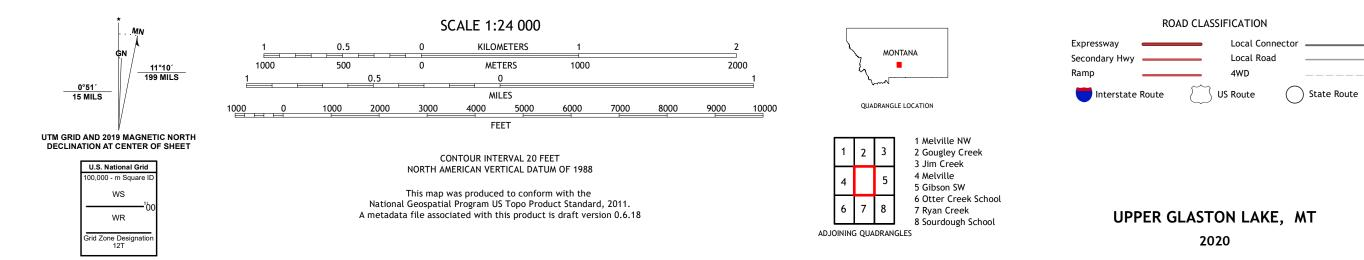
 National Hydrography Dataset, 1899 - 2020

 Contours......National Elevation Dataset, 2006

 Boundaries......Multiple sources; see metadata file 2018 - 2019

 Public Land Survey System.......BLM, 2018

 Wetlands......FWS National Wetlands Inventory 2009 - 2015



NSN. 7 6 4 3 0 1 6 3 7 8 2 6 7 NGA REF NO. US GS X 2 4 K 4 6 4 1 0