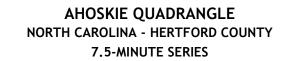
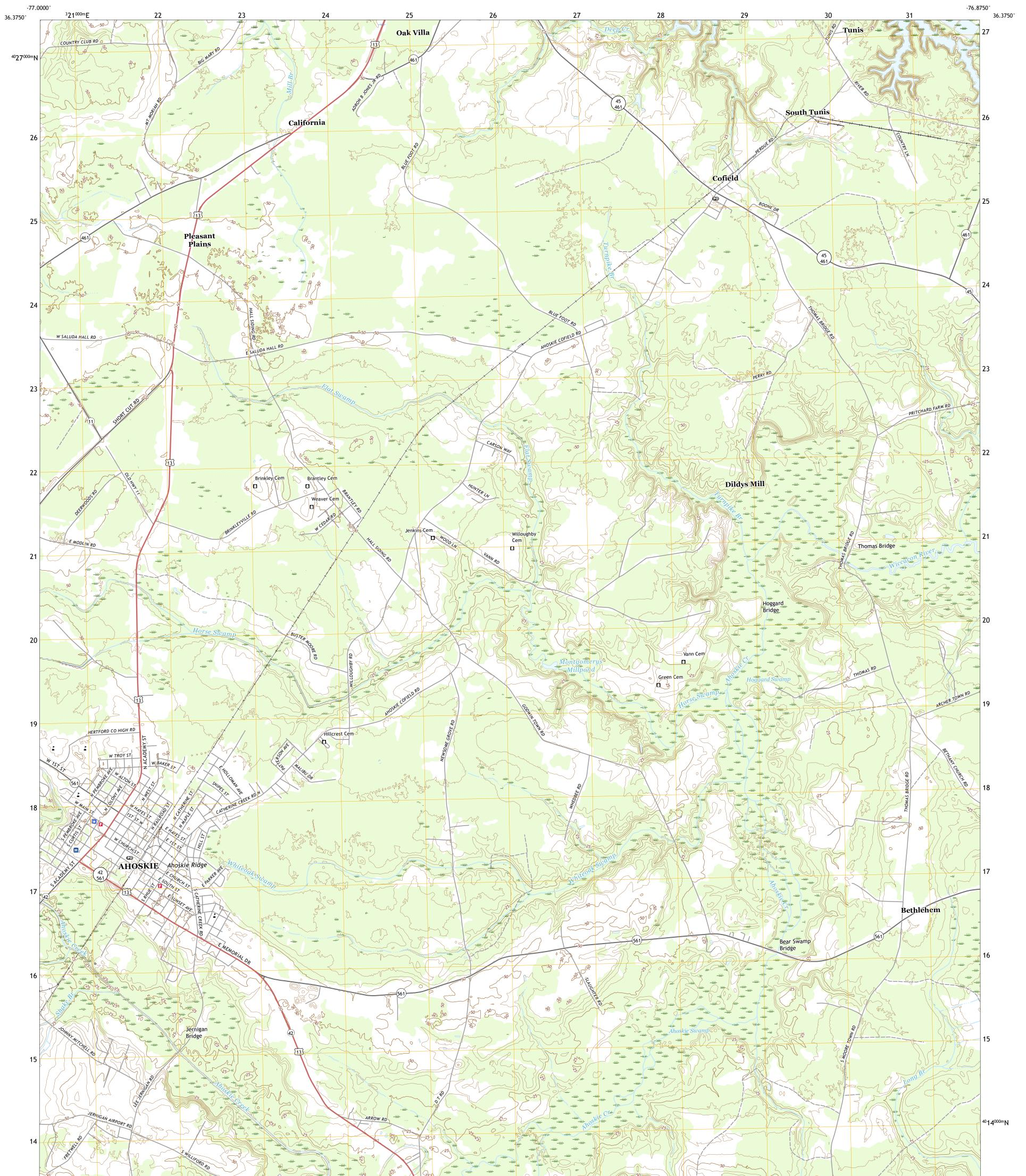


U.S. DEPARTMENT OF THE INTERIOR U.S. GEOLOGICAL SURVEY









Produced by the United States Geological Survey North American Datum of 1983 (NAD83) World Geodetic System of 1984 (WGS84). Projection and 1 000-meter grid:Universal Transverse Mercator, Zone 18S This map is not a legal document. Boundaries may be generalized for this map scale. Private lands within government reservations may not be shown. Obtain permission before entering private lands.

 Imagery.......NAIP, June 2016 - November 2016

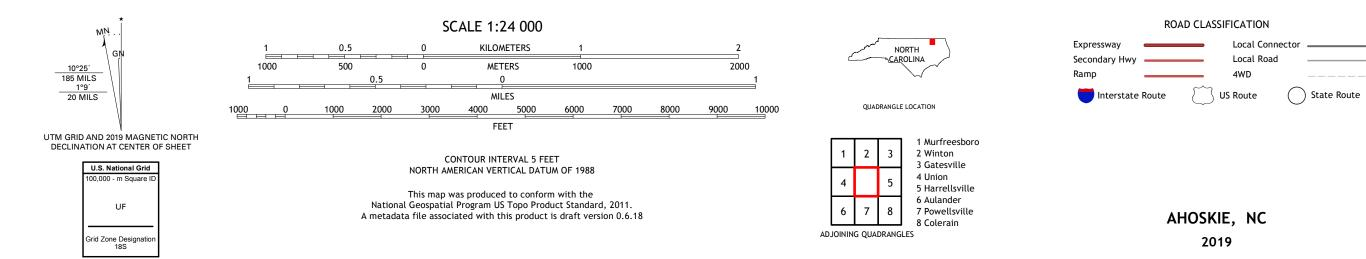
 Roads......U.S.
 Census
 Bureau, 2016

 Names......GNIS, 1980 - 2019

 Hydrography.....National Hydrography Dataset, 1899 - 2018

 Contours.....Nultiple sources; see metadata file 2017 - 2018

 Wetlands.....FWS
 National
 Wetlands
 Inventory
 1982



NSN. 7 6 4 3 0 1 6 3 7 8 4 8 6 NGA REF NO. US GS X 2 4 K 6 9 1 3 9