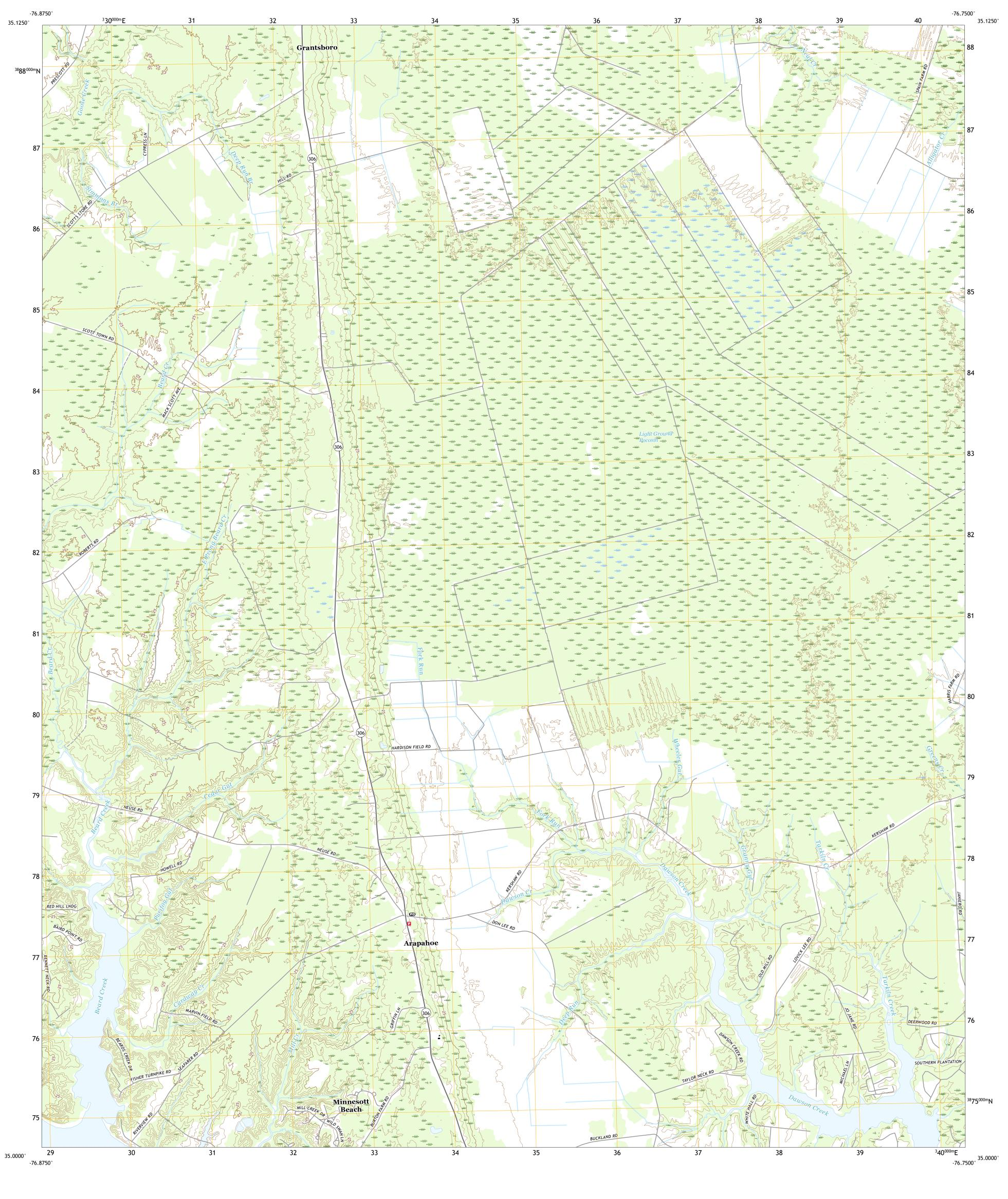
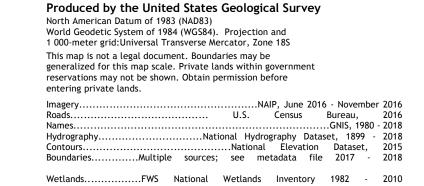

U.S. DEPARTMENT OF THE INTERIOR
U.S. GEOLOGICAL SURVEY

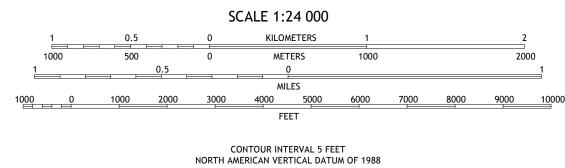




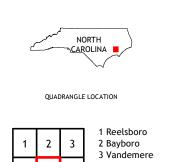


UD

Grid Zone Designatio 18S



This map was produced to conform with the National Geospatial Program US Topo Product Standard, 2011. A metadata file associated with this product is draft version 0.6.18



ADJOINING QUADRANGLES

4 Upper Broad Creek
5 Oriental
6 Havelock
7 Cherry Point

8 Merrimon

