


36.2500°


-80.1250°

FISHERMAN RD



Grid Zone Designation 17S

STOKES CO FORSYTH CO



This map was produced to conform with the National Geospatial Program US Topo Product Standard.



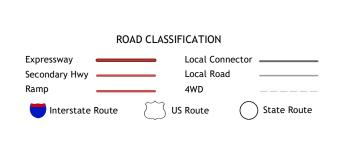
ADJOINING QUADRANGLES

3 Mayodan

4 Walnut Cove 5 Ellisboro

6 Walkertown 7 Belews Creek

8 Summerfield



-80.0000° 36.2500°

GUILFORD CO

STOKESDALE