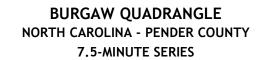
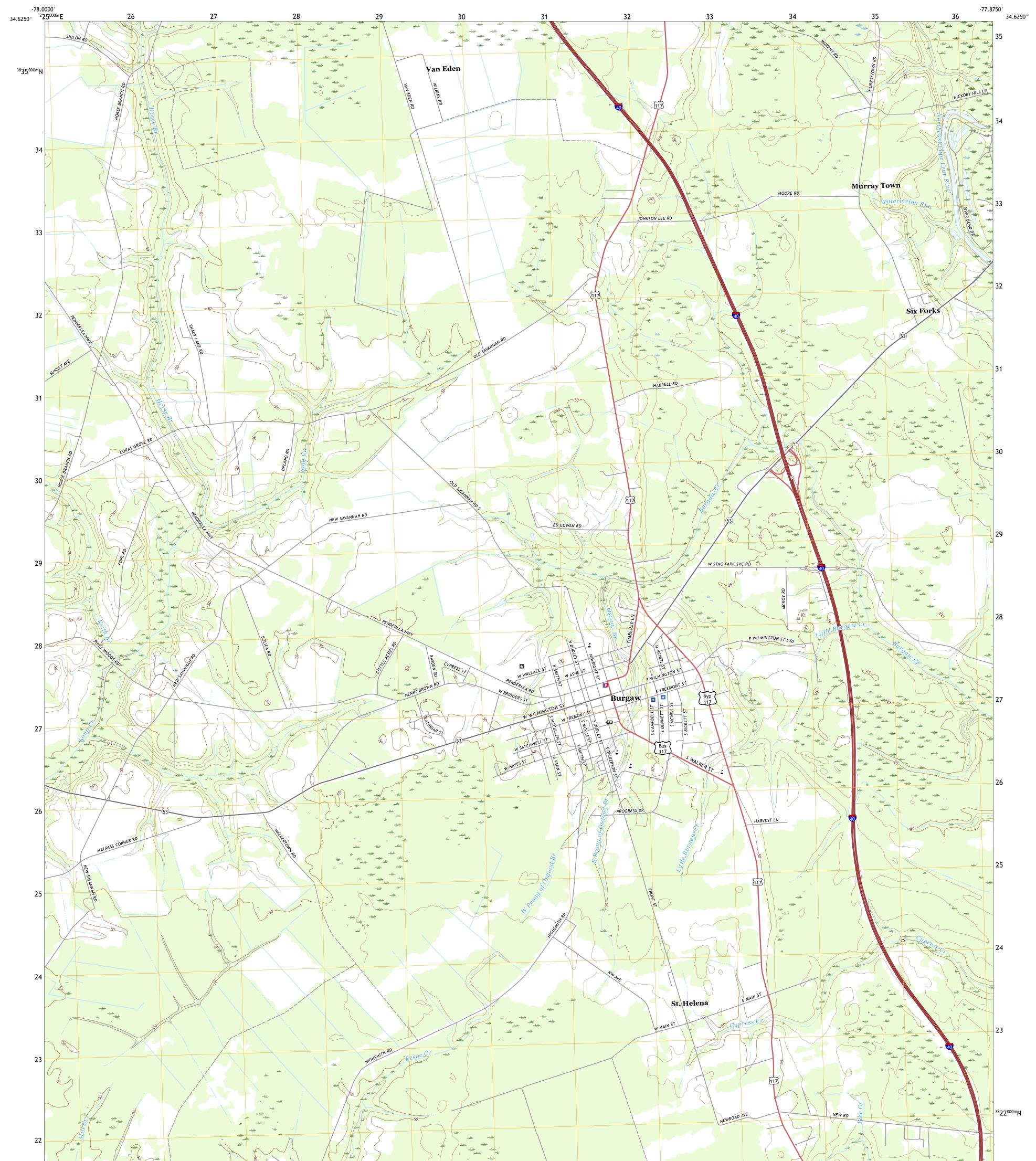


## U.S. DEPARTMENT OF THE INTERIOR U.S. GEOLOGICAL SURVEY



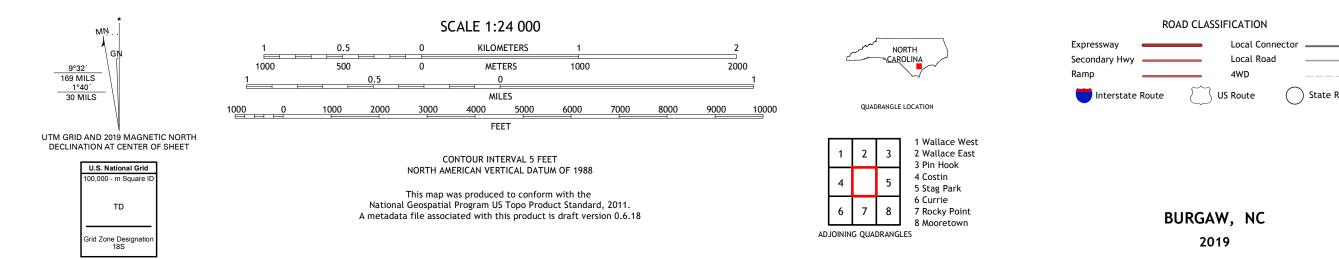






Produced by the United States Geological Survey North American Datum of 1983 (NAD83) World Geodetic System of 1984 (WGS84). Projection and 1 000-meter grid:Universal Transverse Mercator, Zone 17S\18S This map is not a legal document. Boundaries may be generalized for this map scale. Private lands within government reservations may not be shown. Obtain permission before entering private lands.

.....NAIP, May 2016 - November 2016 U.S. Census Bureau, 2016 .....GNIS, 1980 - 2019 .....National Hydrography Dataset, 1899 - 2018 .....National Elevation Dataset, 2008 .....Multiple sources; see metadata file 2017 - 2018 Imagery.... Roads..... Names..... Hydrography..... Contours..... Boundaries.....M Wetlands... ..FWS National Wetlands Inventory 1982 - 2010



NSN. 7643016378570 NGA REF NO. US GS X 24 K 6 2 2 9

\_\_\_\_

State Route