



USEST SEPARCE USEST SEPARCE

BURNSVILLE QUADRANGLE NORTH CAROLINA 7.5-MINUTE SERIES





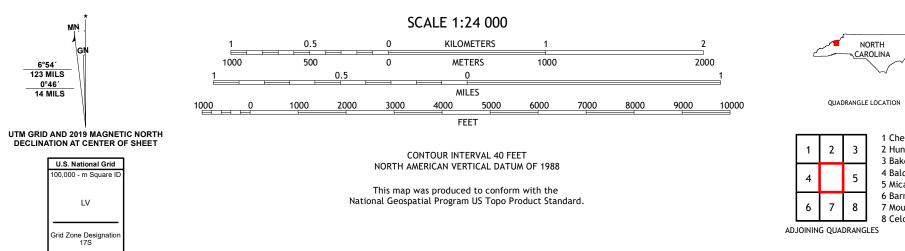
Produced by the United States Geological Survey North American Datum of 1983 (NAD83) World Geodetic System of 1984 (WGS84). Projection and 1 000-meter grid:Universal Transverse Mercator, Zone 175 This map is not a legal document. Boundaries may be generalized for this map scale. Private lands within government reservations may not be shown. Obtain permission before entering private lands.

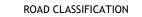
Wetlands.....FWS National Wetlands Inventory Not Available

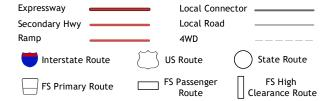
MN

6°54′ 123 MILS

0°46′ 14 MILS







Check with local Forest Service unit for current travel conditions and restrictions.

1 Chestoa 2 Huntdale

3 Bakersville

4 Bald Creek 5 Micaville

6 Barnardsville

7 Mount Mitchell 8 Celo



