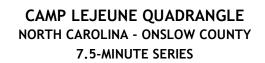
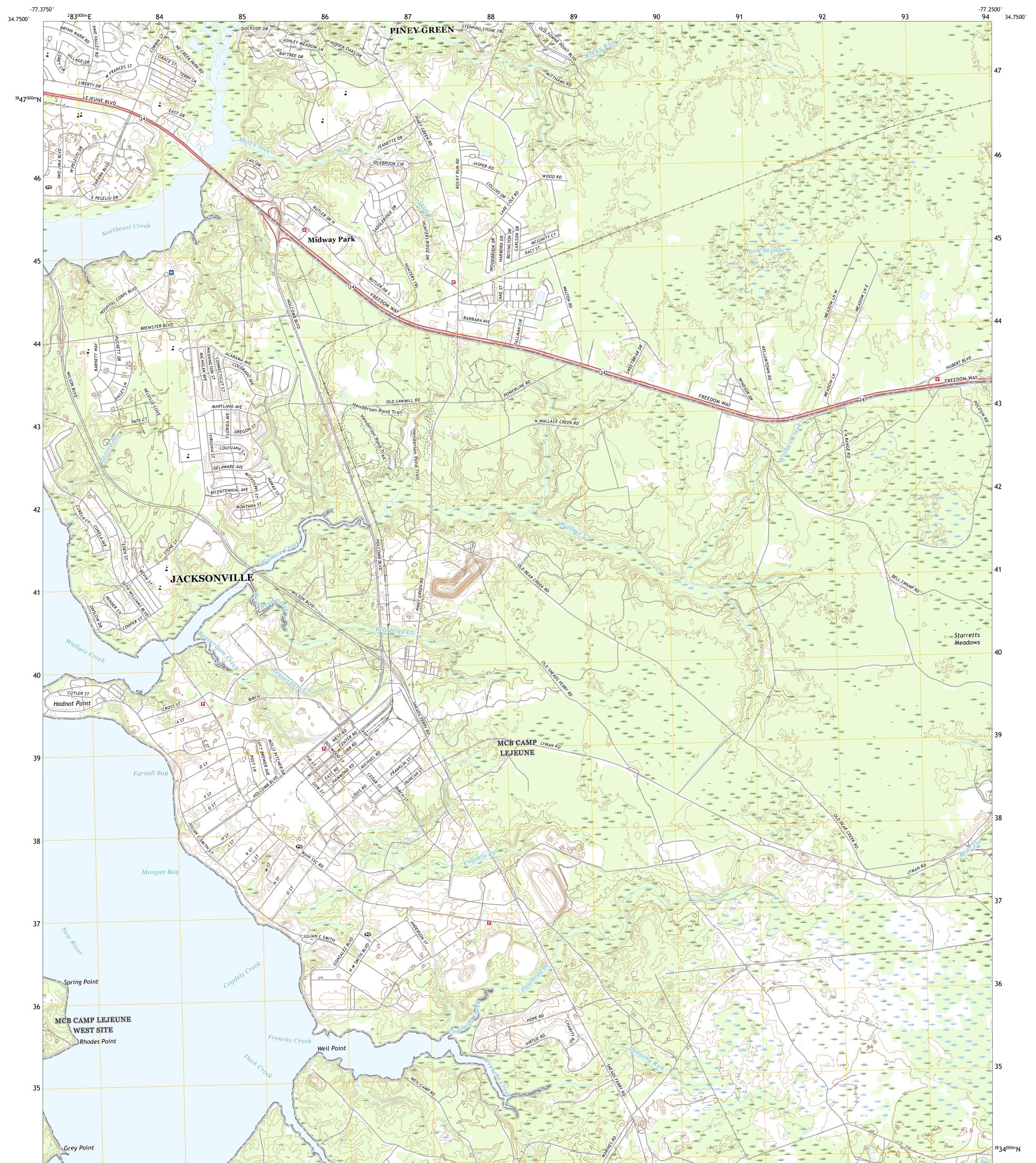



## U.S. DEPARTMENT OF THE INTERIOR U.S. GEOLOGICAL SURVEY










Produced by the United States Geological Survey North American Datum of 1983 (NAD83) World Geodetic System of 1984 (WGS84). Projection and 1 000-meter grid:Universal Transverse Mercator, Zone 18S This map is not a legal document. Boundaries may be generalized for this map scale. Private lands within government reservations may not be shown. Obtain permission before entering private lands.

Imagery......NAIP, July 2016 - November 2016 Roads.....U.S. Census Bureau, 2016 Names.....GNIS, 1980 - 2019 Hydrography.....National Hydrography Dataset, 1899 - 2018 Contours.....National Elevation Dataset, 2015 Boundaries....Multiple sources; see metadata file 2017 - 2018 Wetlands.....FWS National Wetlands Inventory 1981 - 2010



## NSN. 7 6 4 3 0 1 6 3 7 8 5 8 3 NGA REF NO. US GSX24 K 6 9 3 2