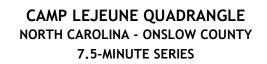
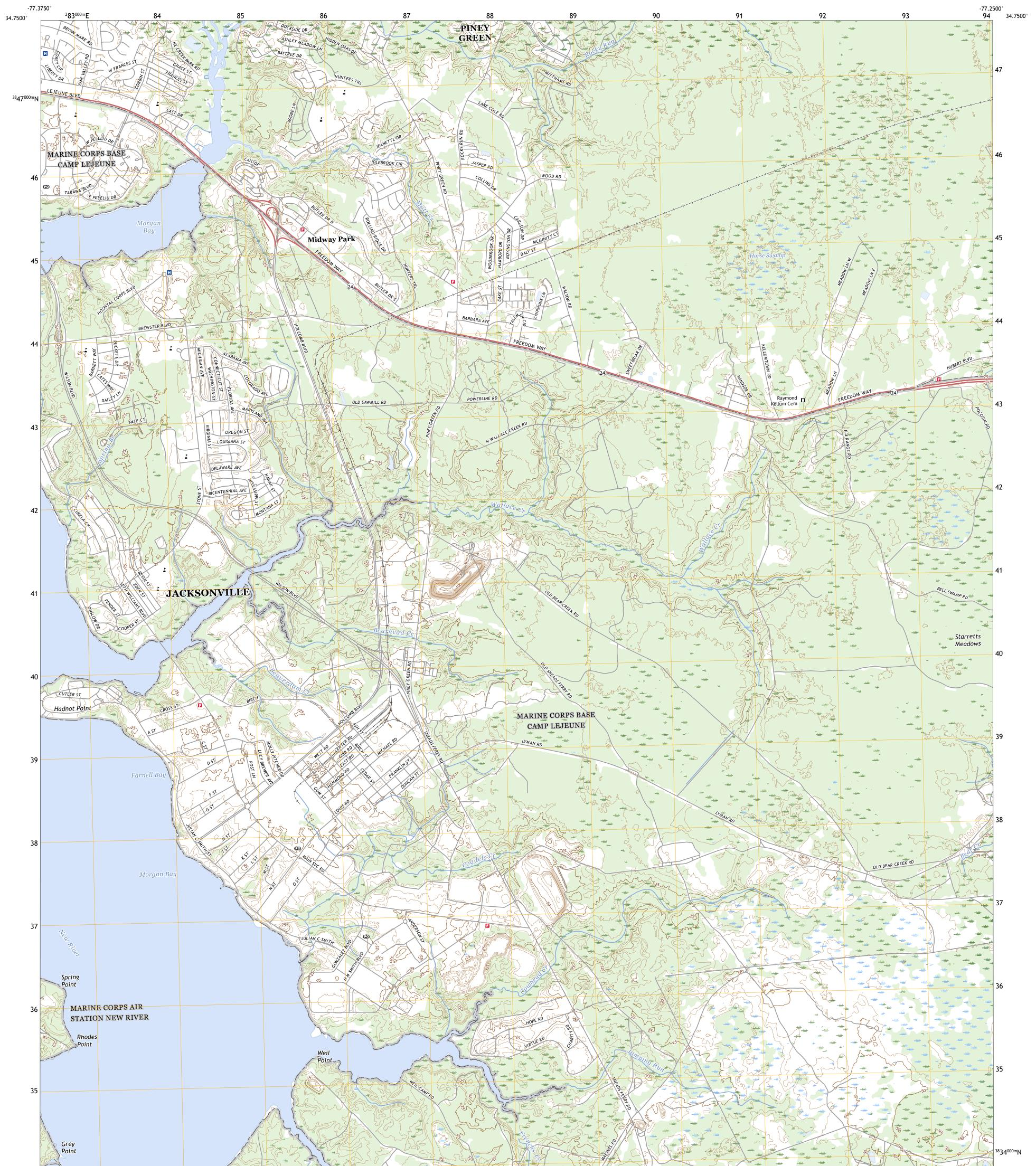
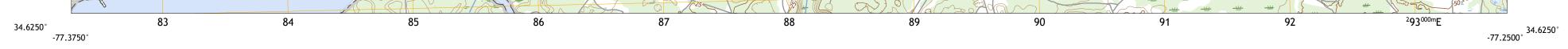


U.S. DEPARTMENT OF THE INTERIOR U.S. GEOLOGICAL SURVEY









Produced by the United States Geological Survey North American Datum of 1983 (NAD83) World Geodetic System of 1984 (WGS84). Projection and 1 000-meter grid:Universal Transverse Mercator, Zone 18S This map is not a legal document. Boundaries may be generalized for this map scale. Private lands within government reservations may not be shown. Obtain permission before entering private lands.

 Imagery......NAIP, October 2020 - October 2020

 Roads......U.S.
 Census
 Bureau,
 2016

 Names......GNIS, 1980 - 2022

 Hydrography.....National
 Hydrography Dataset,
 2004 - 2018

 Contours.....National
 Elevation
 Dataset,
 2015

 Boundaries.....Multiple
 sources;
 see
 metadata
 file
 2019 - 2021

 Wetlands......FWS
 National
 Wetlands
 Inventory
 Not
 Available

