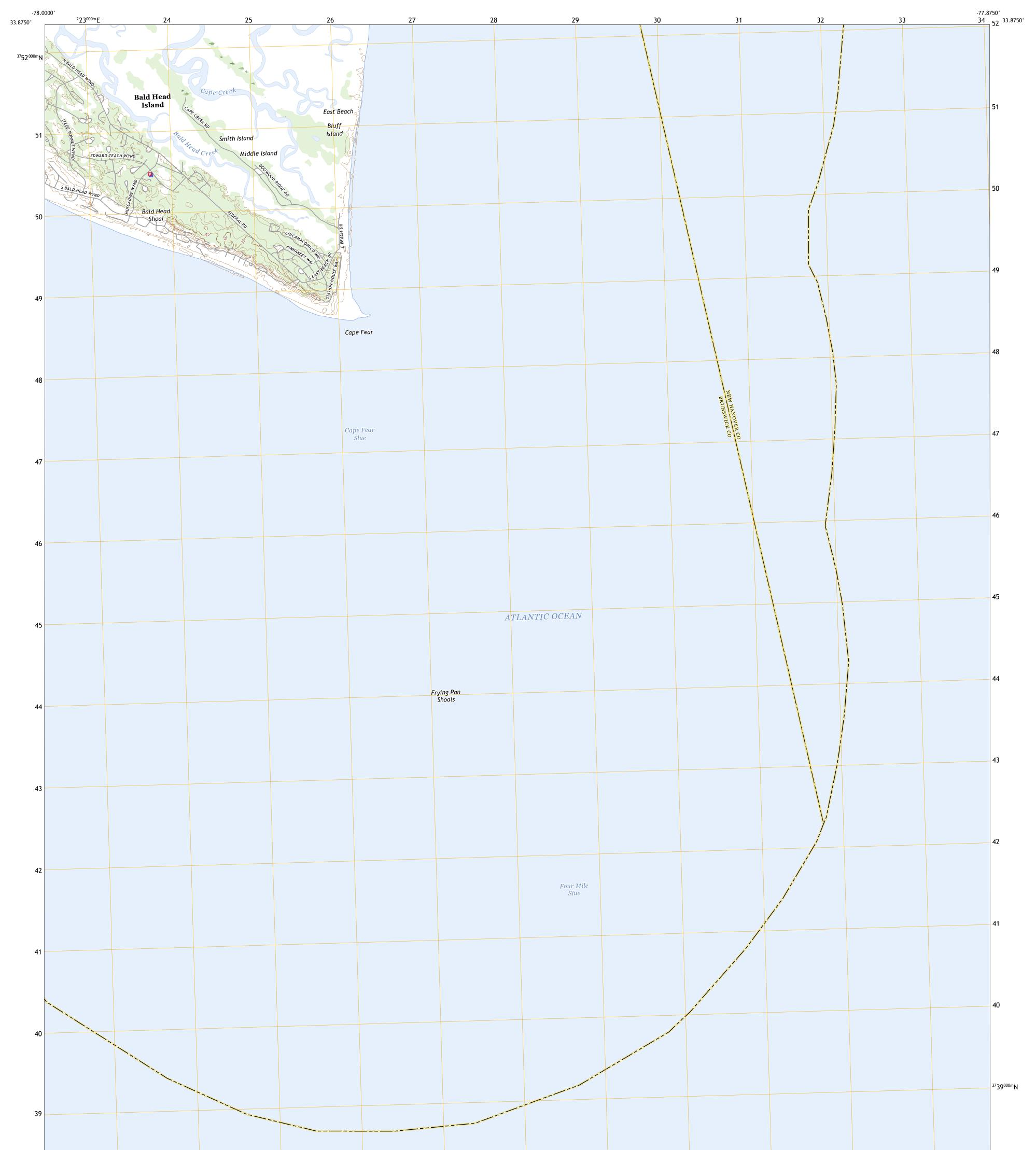
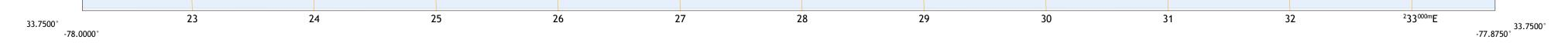


## U.S. DEPARTMENT OF THE INTERIOR U.S. GEOLOGICAL SURVEY



CAPE FEAR QUADRANGLE NORTH CAROLINA 7.5-MINUTE SERIES





Produced by the United States Geological Survey North American Datum of 1983 (NAD83) World Geodetic System of 1984 (WGS84). Projection and 1 000-meter grid:Universal Transverse Mercator, Zone 175\185 This map is not a legal document. Boundaries may be generalized for this map scale. Private lands within government reservations may not be shown. Obtain permission before entering private lands.

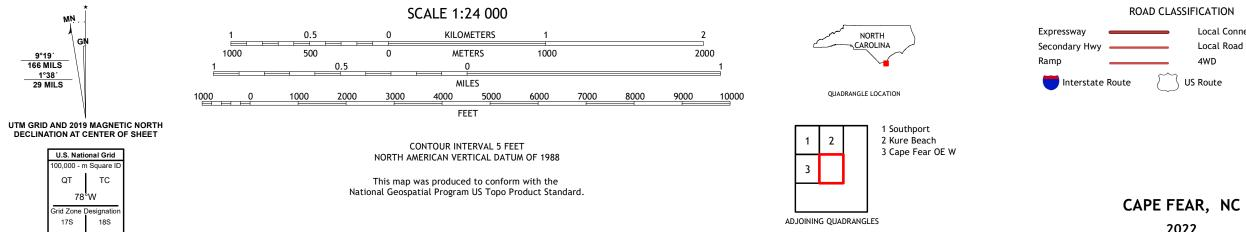
.....NAIP, September 2020 - September 2020 U.S. Census Bureau, 2016 .....GNIS, 1980 - 2021 .....National Hydrography Dataset, 2007 - 2018 .....National Elevation Dataset, 2008 .....Multiple sources; see metadata file 2019 - 2021 Imagery.... Roads..... Names..... Wetlands.... ..FWS National Wetlands Inventory Not Available

MN

78°W

9°19′ 166 MILS

1°38′ 29 MILS



ROAD CLASSIFICATION Local Connector Local Road \_\_\_\_\_ \_\_\_\_ 4WD \_\_\_\_\_ US Route State Route

2022

