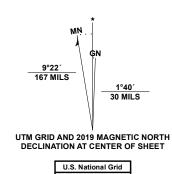
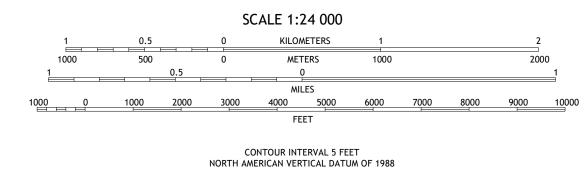


Produced by the United States Geological Survey

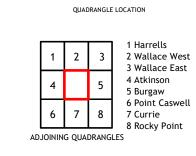


QU TD

78°W



This map was produced to conform with the National Geospatial Program US Topo Product Standard.



NORTH CAROLINA