


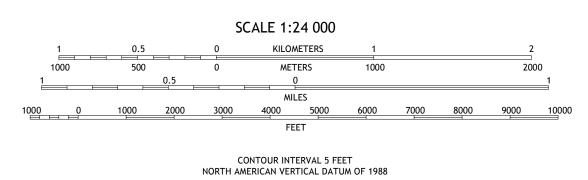
Wetlands...

..FWS National Wetlands Inventory 1998 - 2009

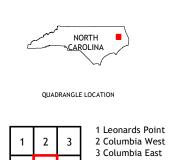


UE

Grid Zone Designation 18S



This map was produced to conform with the National Geospatial Program US Topo Product Standard, 2011. A metadata file associated with this product is draft version 0.6.18



4 Creswell 5 Scotia

8 Fairfield NW

6 New Lake NW 7 8 7 New Lake

ADJOINING QUADRANGLES



