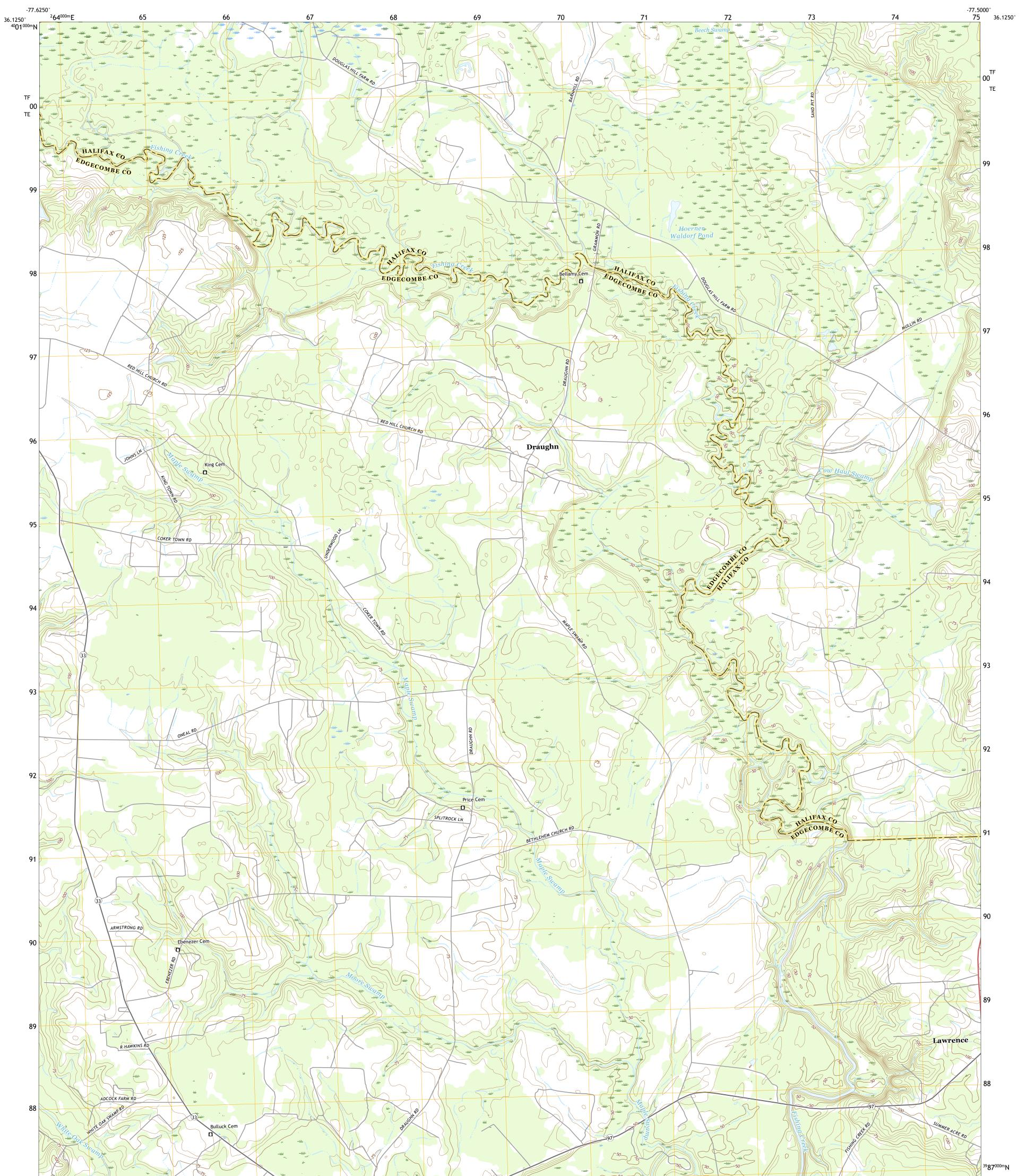
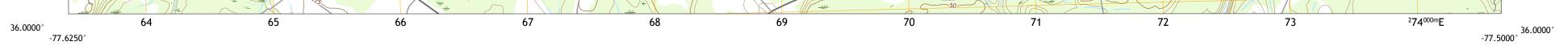


## U.S. DEPARTMENT OF THE INTERIOR U.S. GEOLOGICAL SURVEY



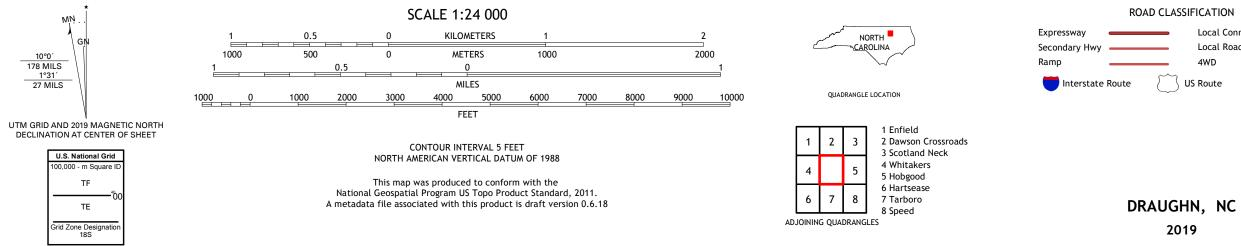
DRAUGHN QUADRANGLE NORTH CAROLINA 7.5-MINUTE SERIES





Produced by the United States Geological Survey North American Datum of 1983 (NAD83) World Geodetic System of 1984 (WGS84). Projection and 1 000-meter grid:Universal Transverse Mercator, Zone 185 This map is not a legal document. Boundaries may be generalized for this map scale. Private lands within government reservations may not be shown. Obtain permission before entering private lands.

.....NAIP, June 2016 - November 2016 U.S. Census Bureau, 2016 .....GNIS, 1980 - 2016 ......National Hydrography Dataset, 2003 - 2018 .....National Elevation Dataset, 2008 .....Multiple sources; see metadata file 2017 - 2018 Imagery.... Roads..... Names..... Hydrography..... Contours.... Boundaries... ..FWS Wetlands 1982 Wetlands... National Inventory



ROAD CLASSIFICATION Local Connector

4WD

Local Road

\_\_\_\_

State Route

