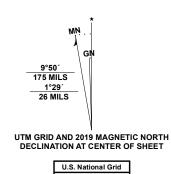
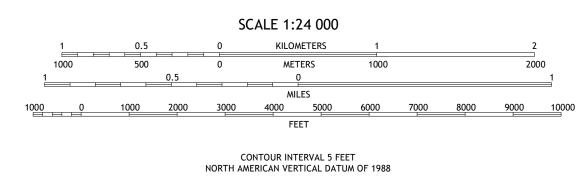


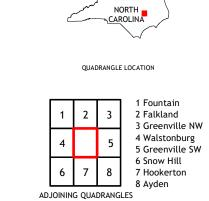
Wetlands Inventory Not Available



Grid Zone Designation



This map was produced to conform with the National Geospatial Program US Topo Product Standard.



Ramp

Secondary Hwy -

Interstate Route

2022