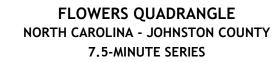
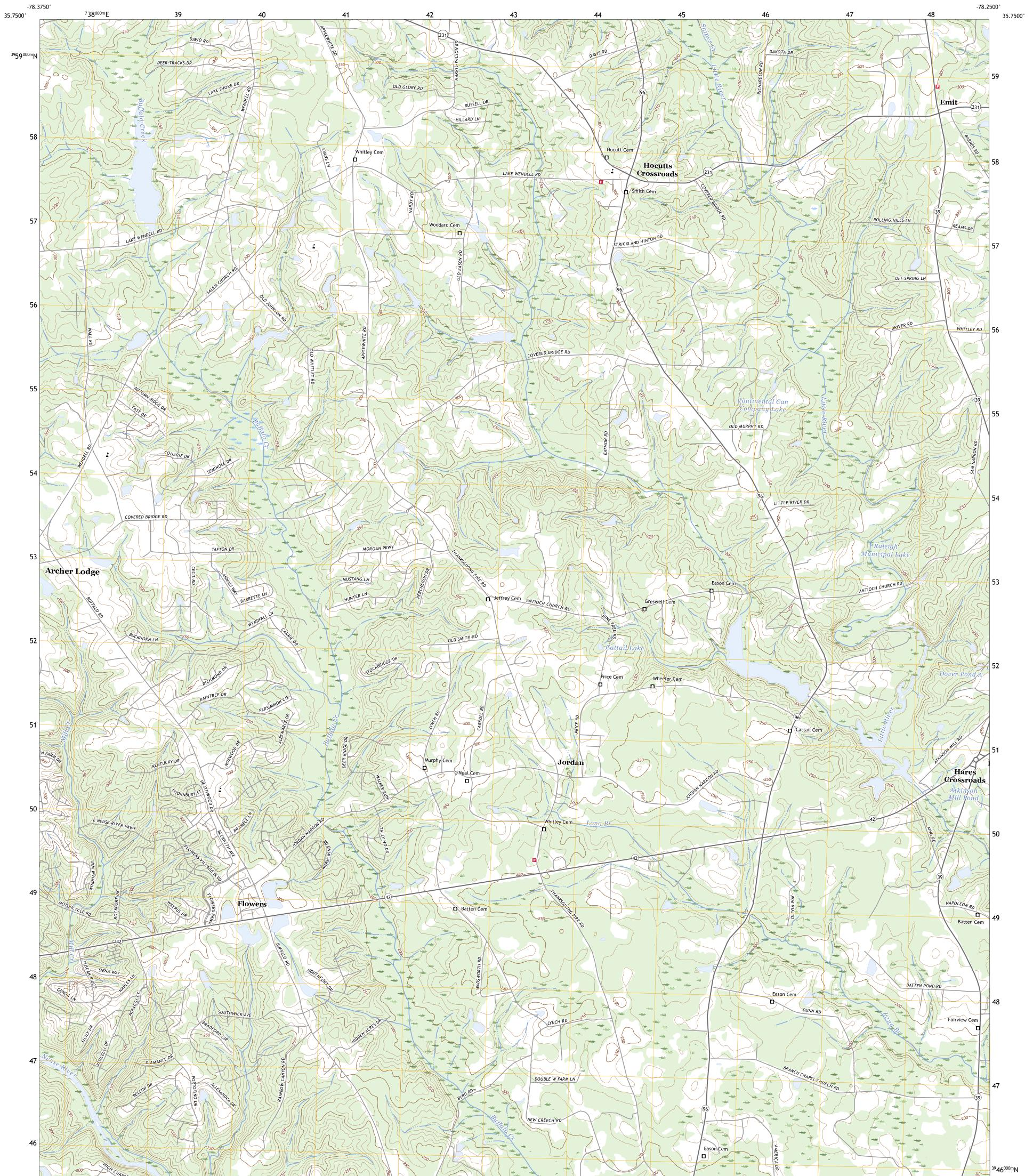


## U.S. DEPARTMENT OF THE INTERIOR U.S. GEOLOGICAL SURVEY





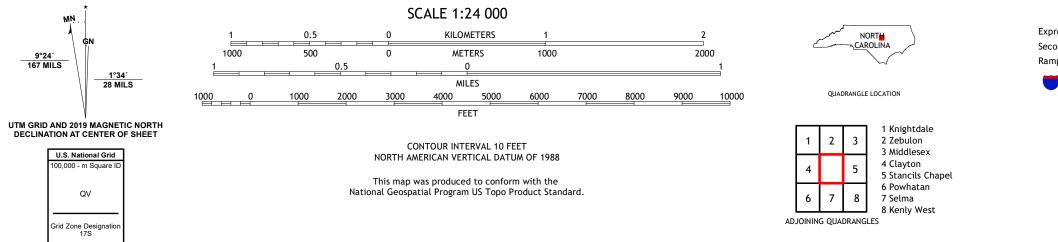




Produced by the United States Geological Survey North American Datum of 1983 (NAD83) World Geodetic System of 1984 (WGS84). Projection and 1 000-meter grid:Universal Transverse Mercator, Zone 175 This map is not a legal document. Boundaries may be generalized for this map scale. Private lands within government reservations may not be shown. Obtain permission before entering private lands.

......NAIP, June 2020 - July 2020 U.S. Census Bureau, 2016 ......GNIS, 1980 - 2022 ......GNIS, 1980 - 2022 ......Autional Hydrography Dataset, 2001 - 2018 ......National Elevation Dataset, 2008 ......Multiple sources; see metadata file 2019 - 2021 Imagery.... Roads..... Names..... Hydrography..... Contours.. Boundaries.... ..FWS National Wetlands Inventory Not Available Wetlands....

9°24′ 167 MILS





FLOWERS, NC

2022

