


Produced by the United States Geological Survey
North American Datum of 1983 (NAD83)
World Geodetic System of 1984 (WGS84). Projection and
1 000-meter grid:Universal Transverse Mercator, Zone 18S

This map is not a legal document. Boundaries may be generalized for this map scale. Private lands within government reservations may not be shown. Obtain permission before

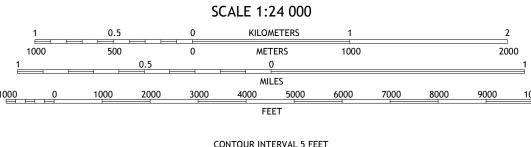
entering private lands.

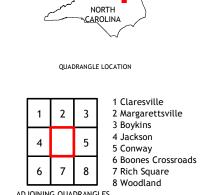
Imagery.... Roads..... Names.....

Wetlands...



Grid Zone Designatio 18S





ADJOINING QUADRANGLES

