
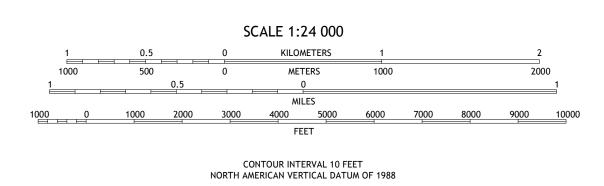


35.7500°



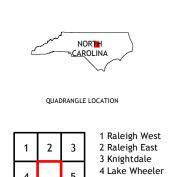
QV

Grid Zone Designation 17S



This map was produced to conform with the National Geospatial Program US Topo Product Standard, 2011.

A metadata file associated with this product is draft version 0.6.18

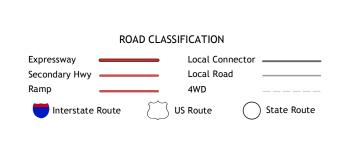


ADJOINING QUADRANGLES

5 Clayton

6 Angier 7 Edmondson

8 Powhatan







35.7500°