
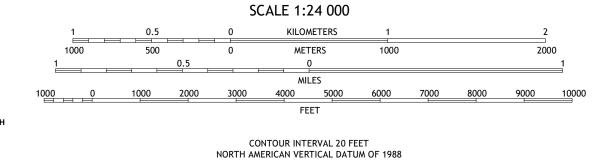


Produced by the United States Geological Survey

North American Datum of 1983 (NAD83)

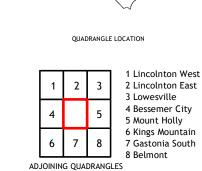


Grid Zone Designati 17S



This map was produced to conform with the

National Geospatial Program US Topo Product Standard.



NORTH CAROLINA

Secondary Hwy -

Ramp