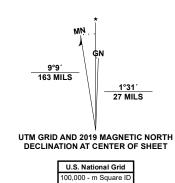
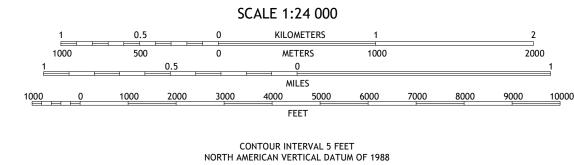


Produced by the United States Geological Survey

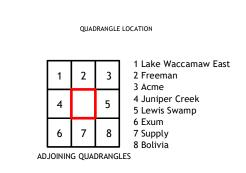


QT

Grid Zone Designatio 17S



This map was produced to conform with the National Geospatial Program US Topo Product Standard.



NORTH CAROLINA

Secondary Hwy -

Interstate Route