






Produced by the United States Geological Survey





PU

Grid Zone Designation 17S



This map was produced to conform with the National Geospatial Program US Topo Product Standard, 2011. A metadata file associated with this product is draft version 0.6.18

QUADRANGLE LOCATION 1 Clifdale 2 Fayetteville 4 Parkton 5 Cedar Creek

NORTH <u>CARO</u>INA

ROAD CLASSIFICATION

US Route

Secondary Hwy -

Interstate Route

Ramp

Local Connector ————

State Route

Local Road

4WD