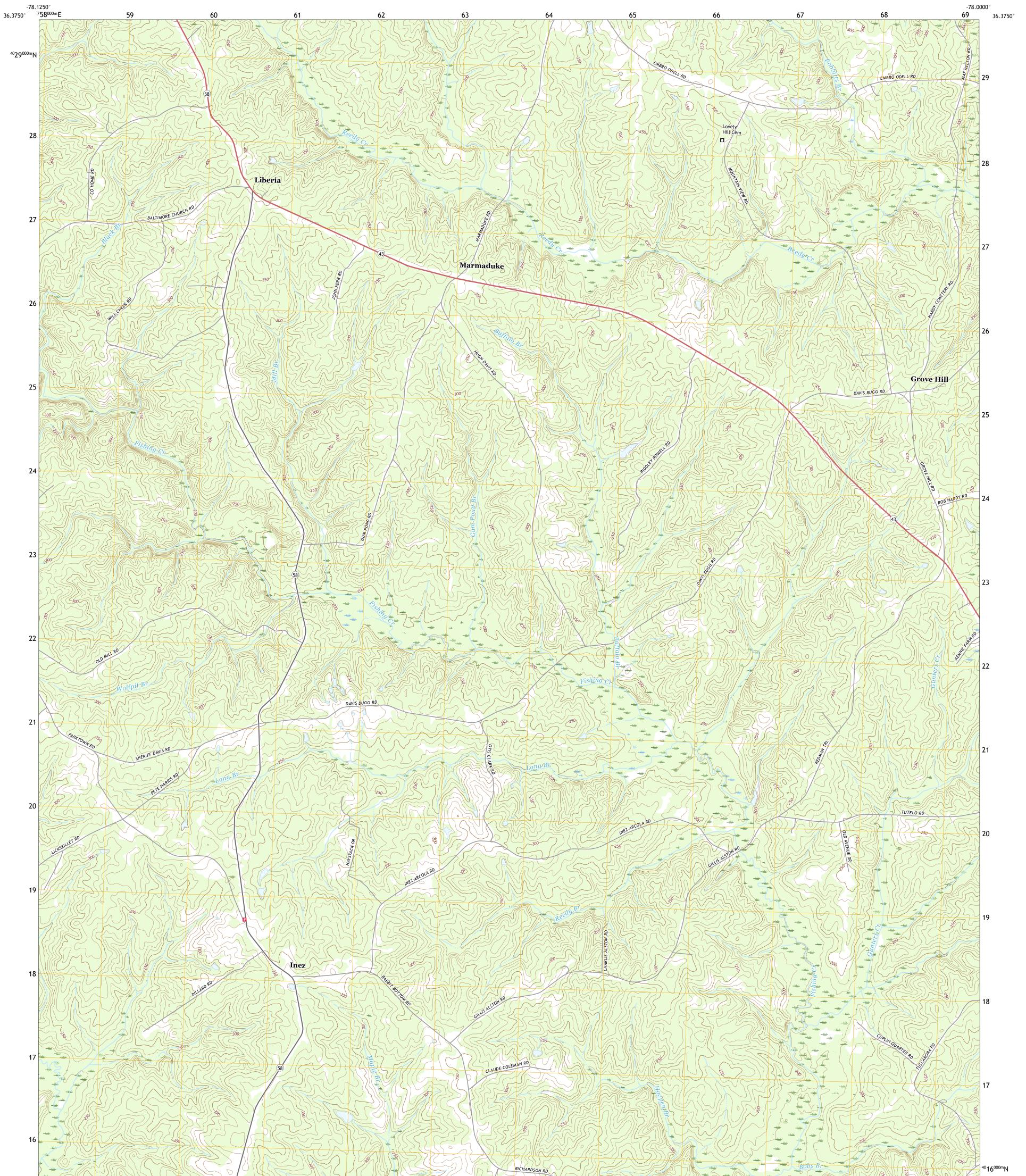
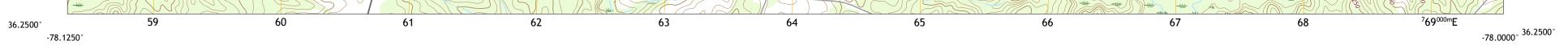


U.S. DEPARTMENT OF THE INTERIOR U.S. GEOLOGICAL SURVEY



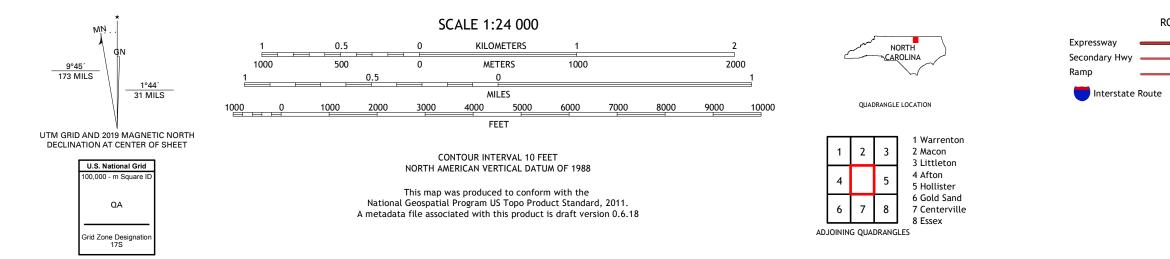
INEZ QUADRANGLE NORTH CAROLINA - WARREN COUNTY 7.5-MINUTE SERIES





Produced by the United States Geological Survey North American Datum of 1983 (NAD83) World Geodetic System of 1984 (WGS84). Projection and 1 000-meter grid:Universal Transverse Mercator, Zone 17S This map is not a legal document. Boundaries may be generalized for this map scale. Private lands within government reservations may not be shown. Obtain permission before entering private lands.

Imagery.......NAIP, May 2016 - November 2016Roads......U.S. Census Bureau, 2016Names......GNIS, 1980 - 2016Hydrography.....National Hydrography Dataset, 2003 - 2018Contours.....National Elevation Dataset, 2008Boundaries.....Multiple sources; see metadata file 2017 - 2018Wetlands......FWS National Wetlands Inventory 1983



NSN. 7643016378862 NGA REF NO. USGSX24K21919

ROAD CLASSIFICATION

US Route

INEZ, NC

2019

Local Connector

State Route

Local Road

4WD