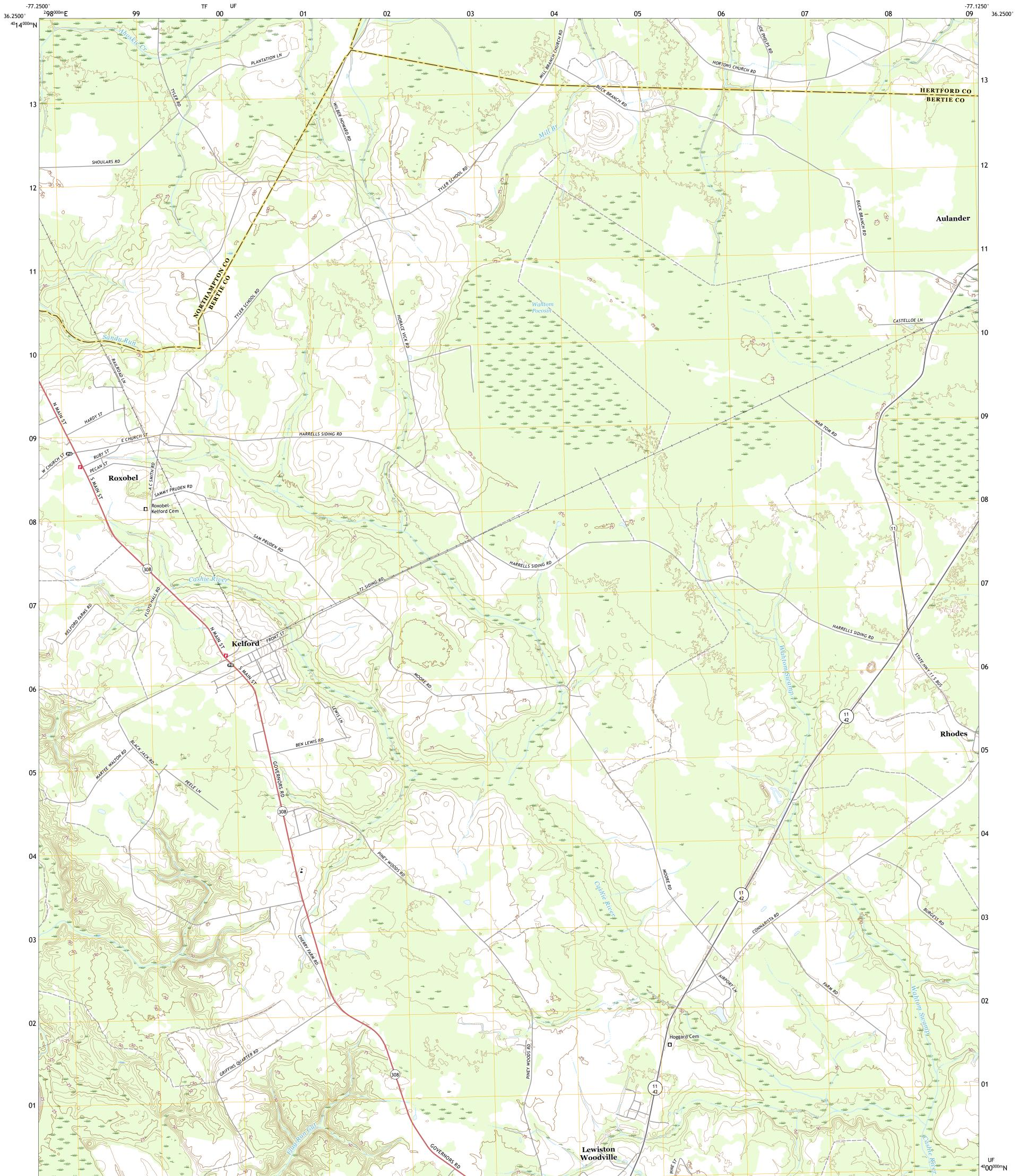
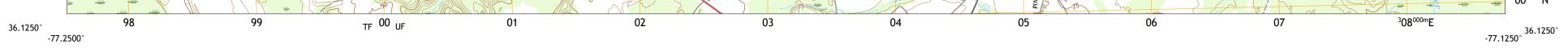


U.S. DEPARTMENT OF THE INTERIOR U.S. GEOLOGICAL SURVEY



KELFORD QUADRANGLE NORTH CAROLINA 7.5-MINUTE SERIES





Produced by the United States Geological Survey North American Datum of 1983 (NAD83) World Geodetic System of 1984 (WGS84). Projection and 1 000-meter grid:Universal Transverse Mercator, Zone 185 This map is not a legal document. Boundaries may be generalized for this map scale. Private lands within government reservations may not be shown. Obtain permission before entering private lands.

 Imagery......NAIP, May 2016 - November 2016

 Roads......Naional Hydrography

 U.S. Census Bureau, 2016

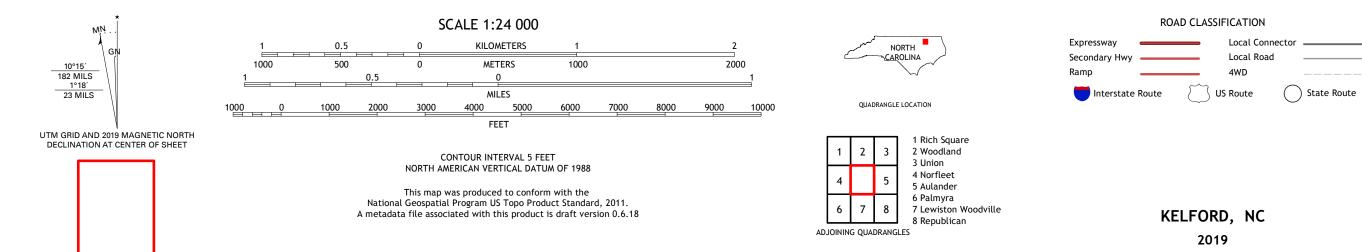
 Names......GNIS, 1980 - 2019

 Hydrography.....National Hydrography Dataset, 1899 - 2018

 Contours.....National Elevation Dataset, 2008 - 2015

 Boundaries.....Multiple sources; see metadata file 2017 - 2018

 Wetlands.....FWS National Wetlands Inventory 1982



NSN. 7 6 4 3 0 1 6 3 7 8 8 8 2 NGA REF NO. US GS X 2 4 K 2 3 1 6 7