


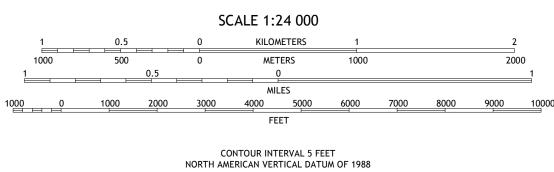


Wetlands

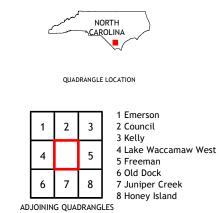


QΤ

Grid Zone Designatio



This map was produced to conform with the National Geospatial Program US Topo Product Standard, 2011. A metadata file associated with this product is draft version 0.6.18



Secondary Hwy —

Interstate Route

Ramp

ROAD CLASSIFICATION

US Route

Local Connector ————

State Route

Local Road

4WD