

4WD

State Route

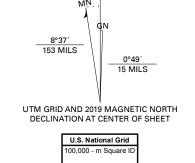
US Route

..FWS National Wetlands Inventory 1983 - 1994

Wetlands...

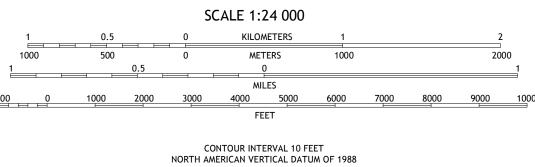
34.8750°

35.0000°

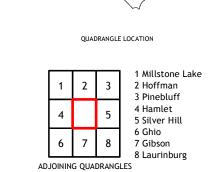


PU

Grid Zone Designatio 17S



This map was produced to conform with the National Geospatial Program US Topo Product Standard, 2011. A metadata file associated with this product is draft version 0.6.18



Ramp

Interstate Route