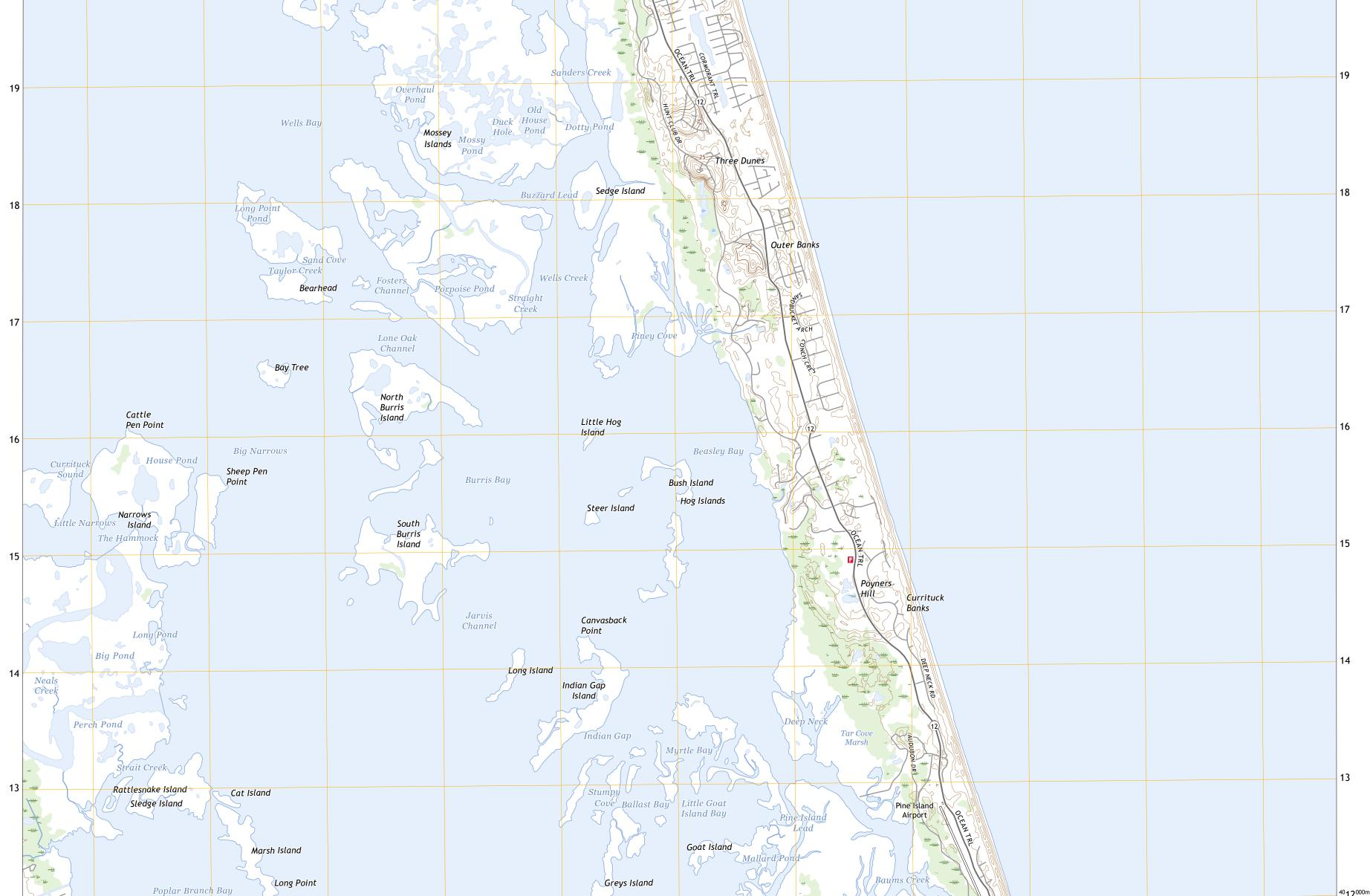

Science for a changing world





-75.8750° -75.7500° <sup>4</sup>22<sup>000m</sup>E 23 24 25 27 28 29 30 31 32 26 36.3750° 36.3750° Currituck Beach Whale Head Hill Whole 25 Head Bay Whale 4025000mN Head Bay 24 24 23 23 22 22 Thorofare Island 21 21 Sanders Bay Thorofar Brant ALBAC Island Brant Island Pond ORIONS WAY 20 Swan Island 20 ATLANTIC OCEAN

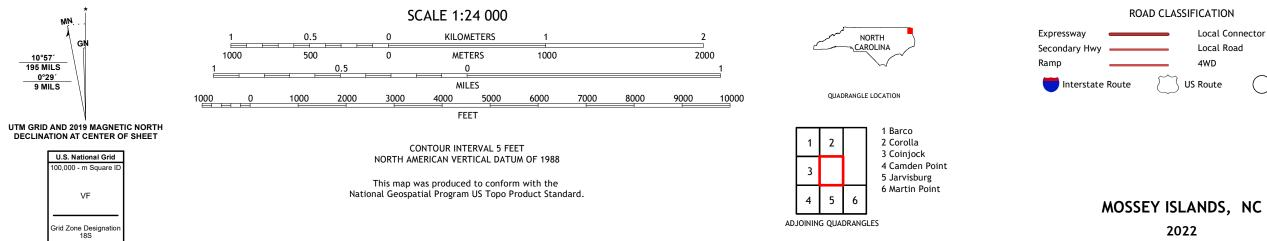




Produced by the United States Geological Survey North American Datum of 1983 (NAD83) World Geodetic System of 1984 (WGS84). Projection and 1 000-meter grid: Universal Transverse Mercator, Zone 18S This map is not a legal document. Boundaries may be generalized for this map scale. Private lands within government reservations may not be shown. Obtain permission before entering private lands.

Imagery.... Roads..... ......NAIP, May 2020 - May 2020 U.S. Census Bureau, 2016 .....GNIS, 1980 - 2018 Names..... .....National Hydrography Dataset, 2004 - 2021 .....National Elevation Dataset, 2015 .....Multiple sources; see metadata file 2019 - 2021 Hydrography..... Contours.. Boundaries.... ..FWS National Wetlands Inventory Not Available Wetlands....

10°57′ 195 MILS





2022

