



Secondary Hwy —

Interstate Route

Ramp

..FWS National Wetlands Inventory Not Available

Produced by the United States Geological Survey


World Geodetic System of 1984 (WGS84). Projection and

1 000-meter grid:Universal Transverse Mercator, Zone 17S

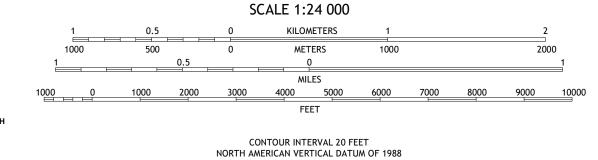
This map is not a legal document. Boundaries may be

North American Datum of 1983 (NAD83)

Wetlands...

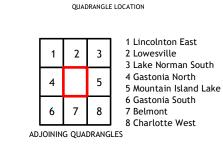


Grid Zone Designati 17S



This map was produced to conform with the

National Geospatial Program US Topo Product Standard.



NORTH CAROLINA ROAD CLASSIFICATION

US Route

Local Connector ——

State Route

Local Road

4WD