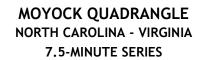
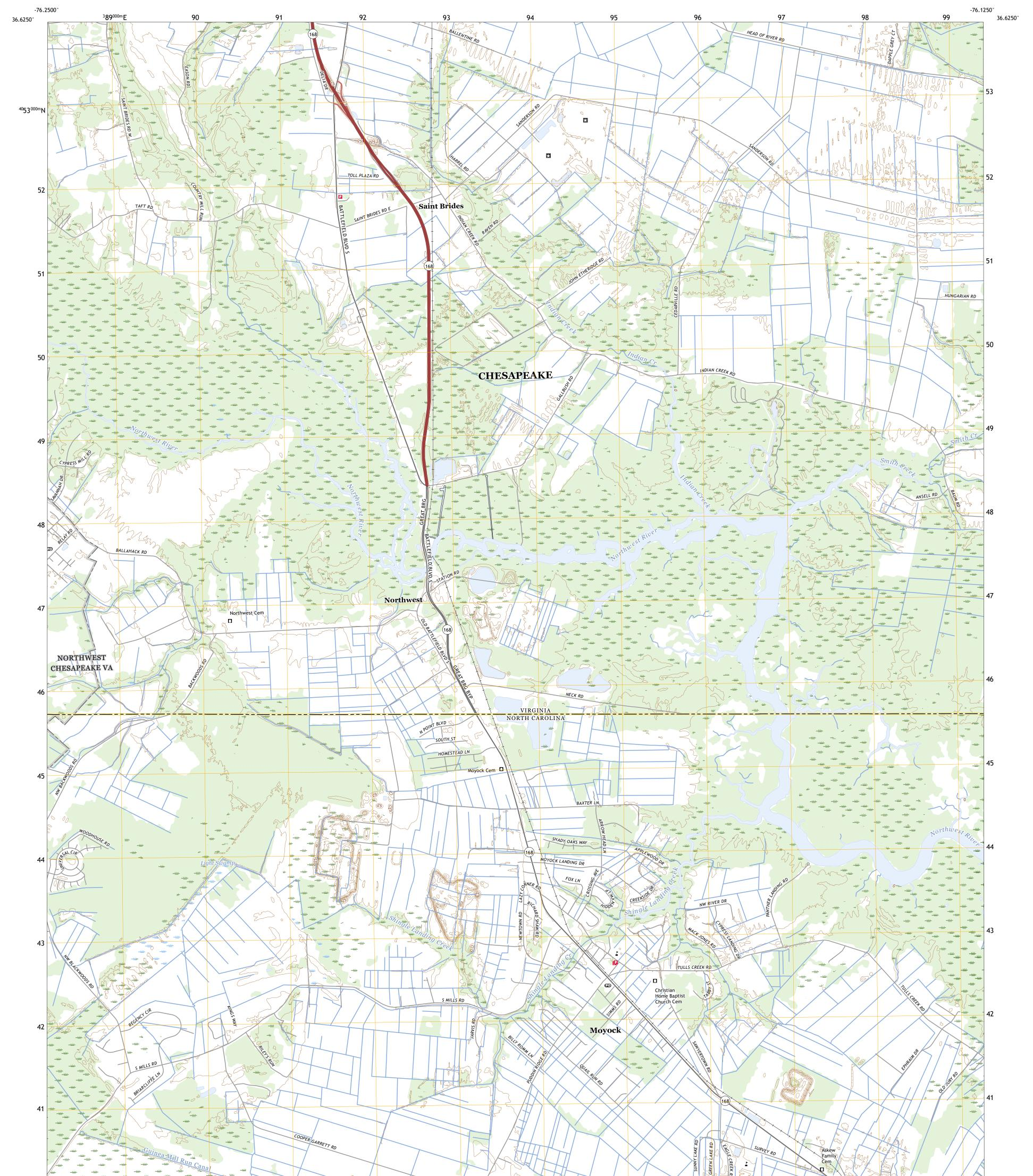


## U.S. DEPARTMENT OF THE INTERIOR U.S. GEOLOGICAL SURVEY









Produced by the United States Geological Survey North American Datum of 1983 (NAD83) World Geodetic System of 1984 (WGS84). Projection and 1 000-meter grid:Universal Transverse Mercator, Zone 185 This map is not a legal document. Boundaries may be generalized for this map scale. Private lands within government reservations may not be shown. Obtain permission before entering private lands.

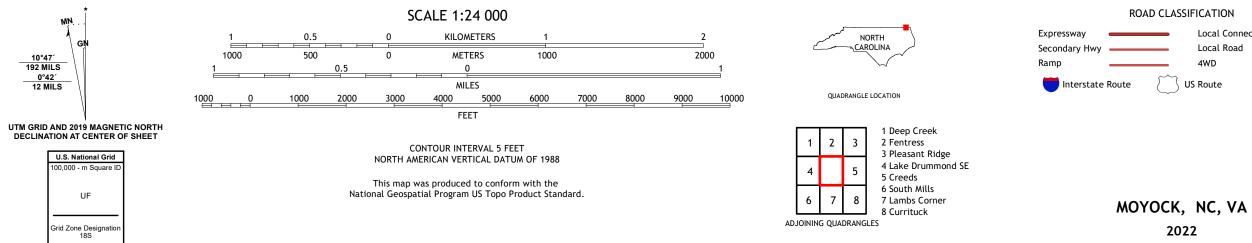
Imagery.... Roads..... Names..... Hydrography..... Contours.. Boundaries.... ..FWS National Wetlands Inventory 1990 - 2000 Wetlands...

MN

10°47′ 192 MILS

0°42′ 12 MILS

GN



ROAD CLASSIFICATION Local Connector Local Road \_\_\_\_\_ 4WD US Route State Route

2022

