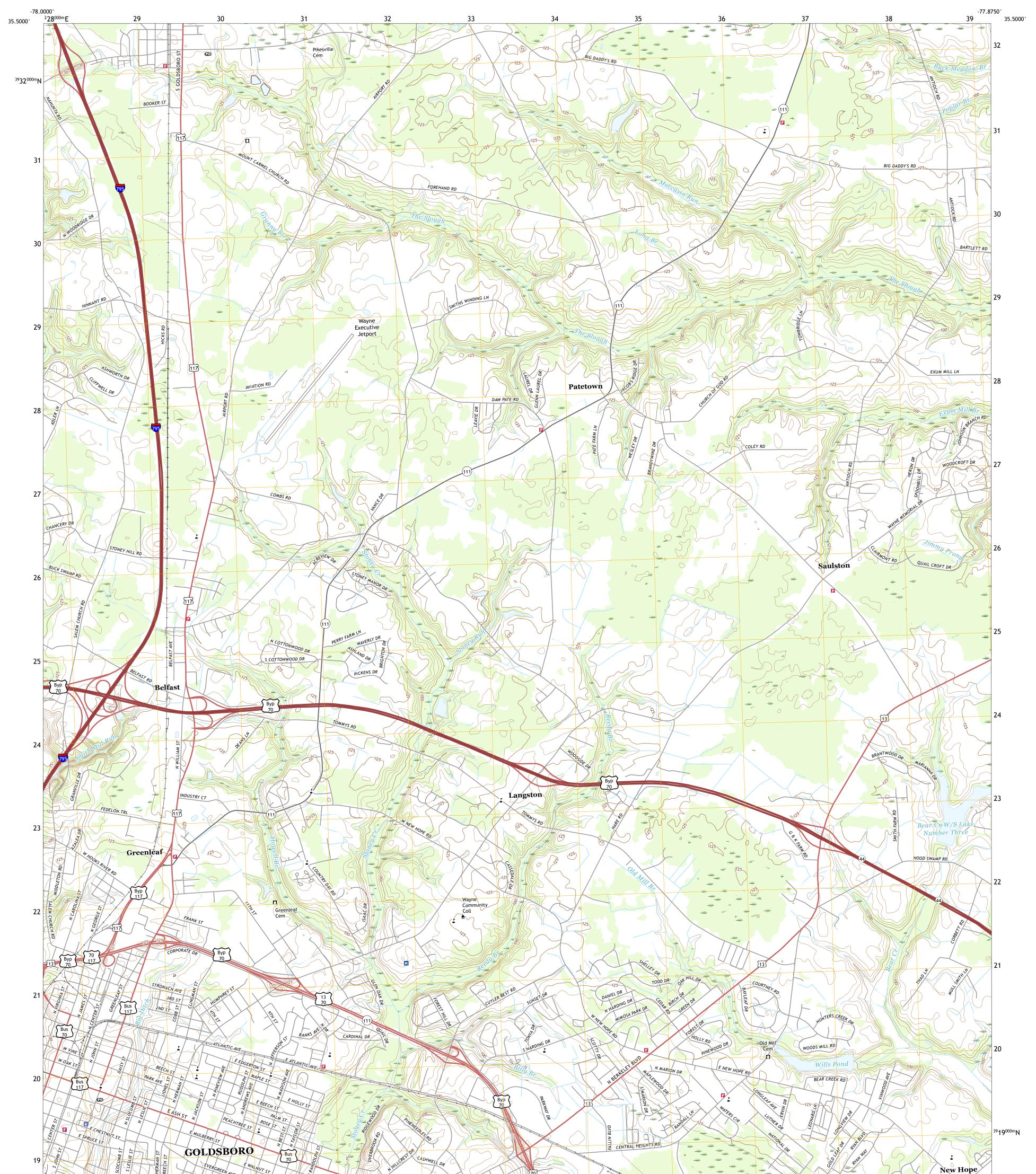
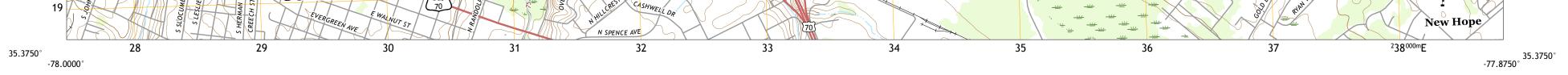


U.S. DEPARTMENT OF THE INTERIOR U.S. GEOLOGICAL SURVEY



NORTHEAST GOLDSBORO QUADRANGLE NORTH CAROLINA - WAYNE COUNTY 7.5-MINUTE SERIES





Produced by the United States Geological Survey North American Datum of 1983 (NAD83) World Geodetic System of 1984 (WGS84). Projection and 1 000-meter grid:Universal Transverse Mercator, Zone 175\18S This map is not a legal document. Boundaries may be generalized for this map scale. Private lands within government reservations may not be shown. Obtain permission before entering private lands.

 Imagery......NAIP, May 2016 - November 2016

 Roads......U.S.
 Census
 Bureau,
 2016

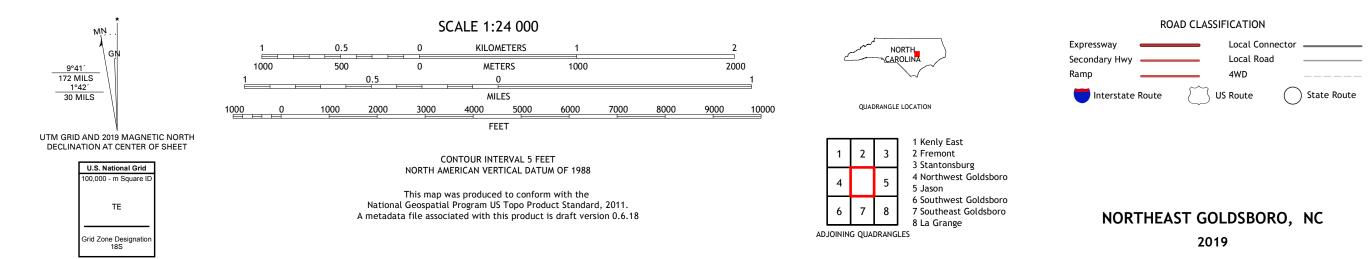
 Names......GNIS, 1980 - 2018

 Hydrography.....National
 Hydrography Dataset,
 1899 - 2018

 Contours....National
 Elevation
 Dataset,
 2008

 Boundaries.....Multiple
 sources; see
 metadata
 file
 2017 - 2018

 Wetlands......FWS
 National
 Wetlands
 Inventory
 1982 - 1983



NSN. 7 6 4 3 0 1 6 3 7 9 0 5 2 NGA REF NO. US GS X 2 4 K 3 2 5 0 8